

broadbandillino s.org



broadbandillino

Better Broadband, Better Lives

Many communities in Illinois are missing economic, educational, and other opportunities because they lack access to fast, affordable broadband internet service. Broadband is not a luxury; it is essential. Broadband enables:

- ~
 - Job creation—businesses
 grow by locating in areas with broadband.
- Education—students do homework and take courses online.



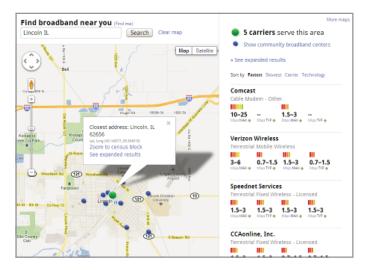
- Healthcare—rural residents consult with doctors and specialists via internet video.
- and manage their crops, and monitor weather forecasts.
 Public safety—faster and

Agriculture—farmers sell

- Public safety—faster and more efficient fire and police response relies on better broadband.
- Family—video and audio conference with friends and relatives in distant places.

- **Energy**—the "smart grid" improves reliability and provides savings.
- Government—broadband provides more accessible and transparent services to citizens.

The Partnership for a Connected Illinois (PCI) collects data about broadband availability and works with local communities in Illinois to make broadband available throughout the state. At PCI's website, broadbandillinois.org, you can find:



Service providers with internet availability in your area.

Community centers near you that may offer broadband access to the public (such as libraries and senior centers).

Maps, data, and research related to broadband coverage and demand.

Latest news and reports about broadband.

Stories about how broadband, or the lack of it, affects the lives of people like you. (Contribute your own story.)

Get involved

Broadband affects you and your community. You can help by contacting local officials, businesses, schools, and other institutions, or just by attending a meeting in your area.



How the Partnership for a Connected Illinois can help you get better broadband for your community

We can help you identify and organize local people and institutions who will benefit from better broadband, help build an organization to communicate with public and private parties, and offer advice based on successful efforts in other parts of Illinois.

Bringing better broadband to your community typically involves three steps:

Convening local interested parties

- Identify those who can benefit from getting new broadband access, current users who need faster speeds, and those who can supply and manage broadband systems (existing providers or newcomers).
- Pull together people who need to be involved, including those working in economic and job development, local government, education, healthcare, and business.

2 Connecting people to work together

- □ Form a local coalition.
- Facilitate meetings and share successes in other parts of Illinois, from communities like yours.
- Establish effective partnerships within the broader community.
- Draft a community plan with realizable technical and financing goals.

3 Collaborating to achieve plan goals

- Learn about, and get access to, an array of financing options.
- Provide training and advice on broadband technology and implementation.
- Pool resources with other communities near you.

Want Better Broadband, Better Lives?

To get started, email outreach@broadbandillinois.org, visit broadbandillinois.org, or call (217) 886-4553.

broadbandillino s.org

531 East Washington Street Springfield, Illinois 62701

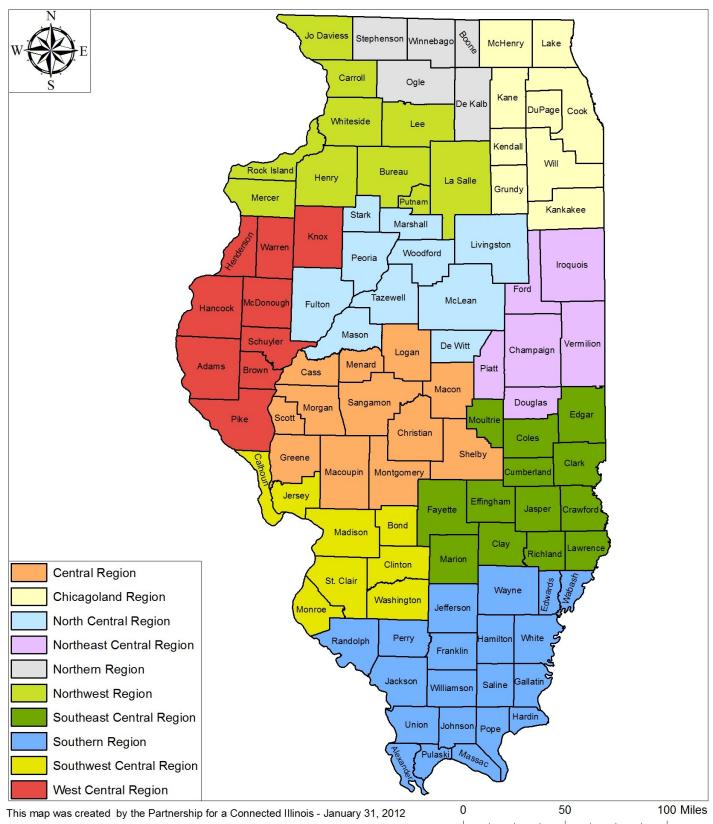
facebook.com/broadbandillinois
 @brobandillinois

The Partnership for a Connected Illinois, Inc. (PCI), is a 501(c)(3) non-profit organization based in Springfield, Illinois. Its missions are to ensure broadband access throughout the State of Illinois, maximize broadband's impact and use, and collect and publish broadband-related data, information, and research. (1



broadbandillino s.org eTeams

Statewide eTeam Map

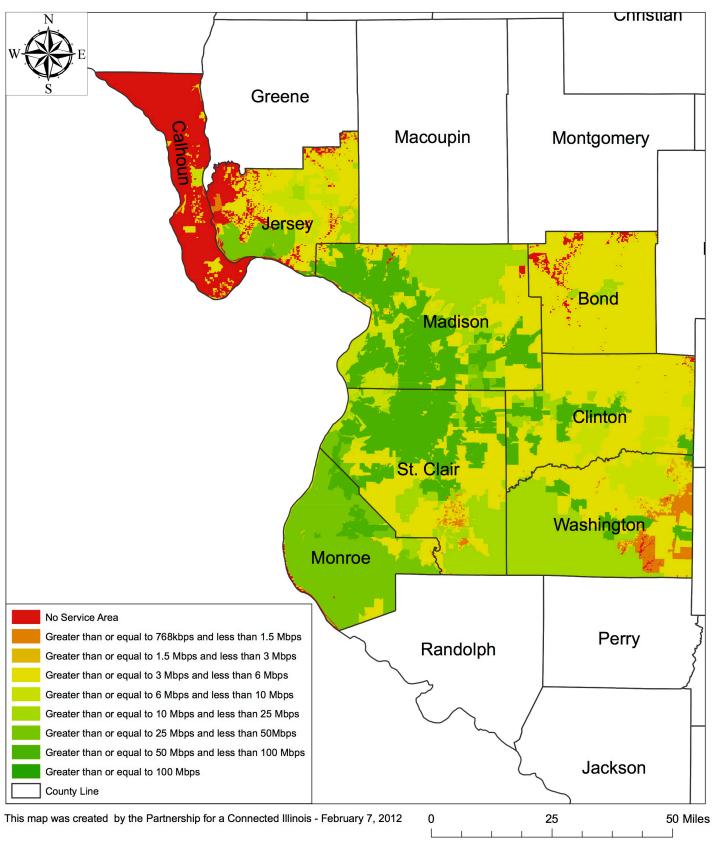


broadbandillino s.org



broadbandillino s.org eTeams

Southwest Central Region Speed Tiers



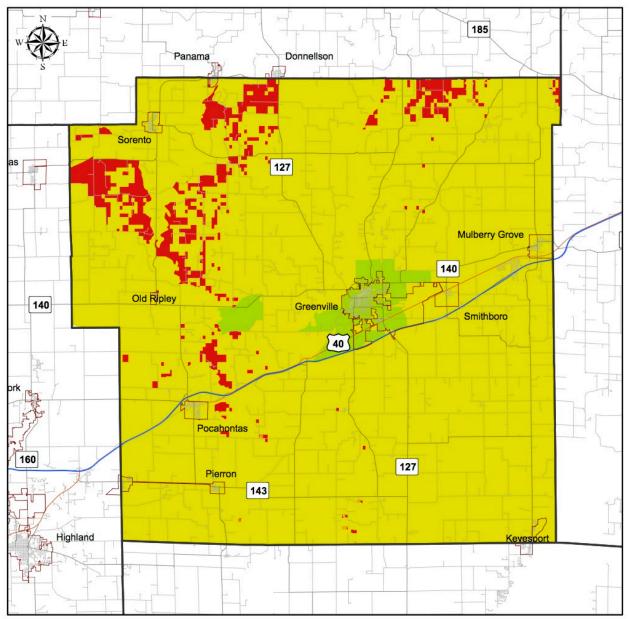
broadbandillino is.org





Bond County

Round Four - Data Current as of June 30, 2011



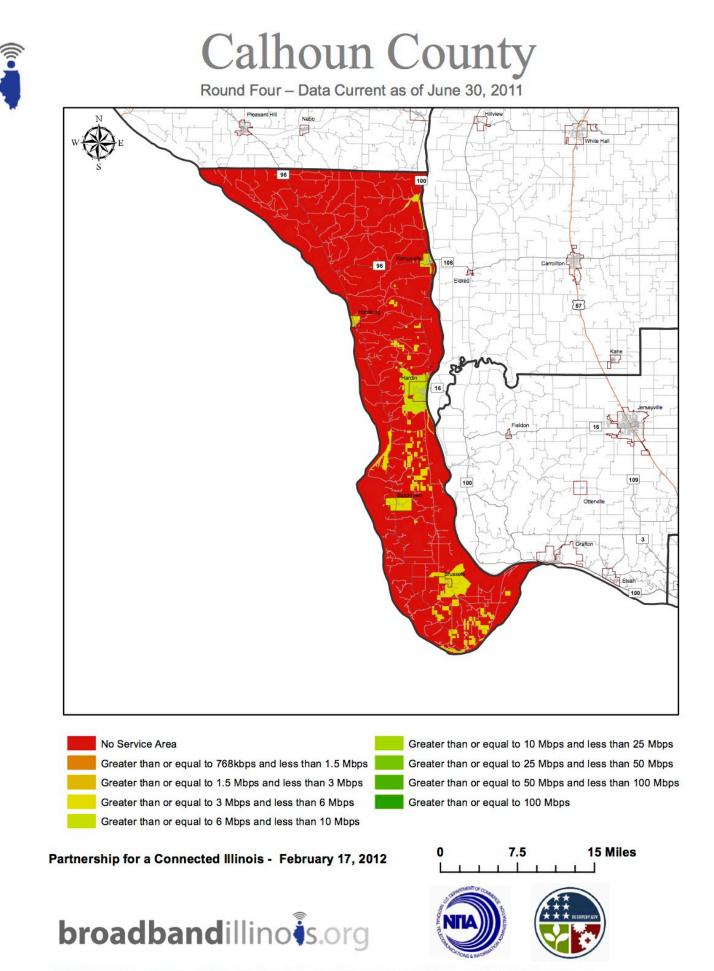
- No Service Area
- Greater than or equal to 768kbps and less than 1.5 Mbps Greater than or equal to 1.5 Mbps and less than 3 Mbps Greater than or equal to 3 Mbps and less than 6 Mbps Greater than or equal to 6 Mbps and less than 10 Mbps

Greater than or equal to 10 Mbps and less than 25 Mbps Greater than or equal to 25 Mbps and less than 50 Mbps Greater than or equal to 50 Mbps and less than 100 Mbps Greater than or equal to 100 Mbps

Partnership for a Connected Illinois - February 17, 2012

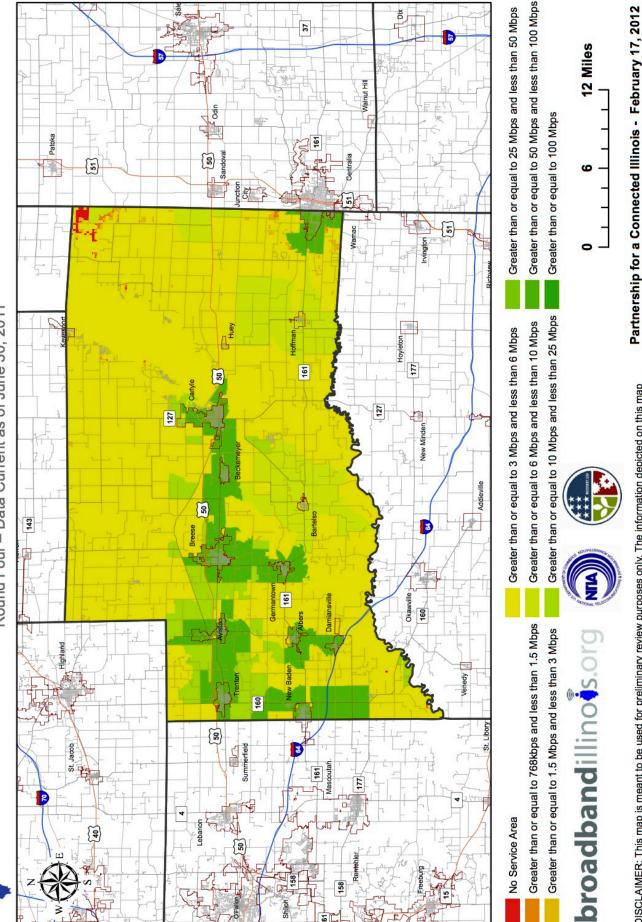


broadbandillino s.org





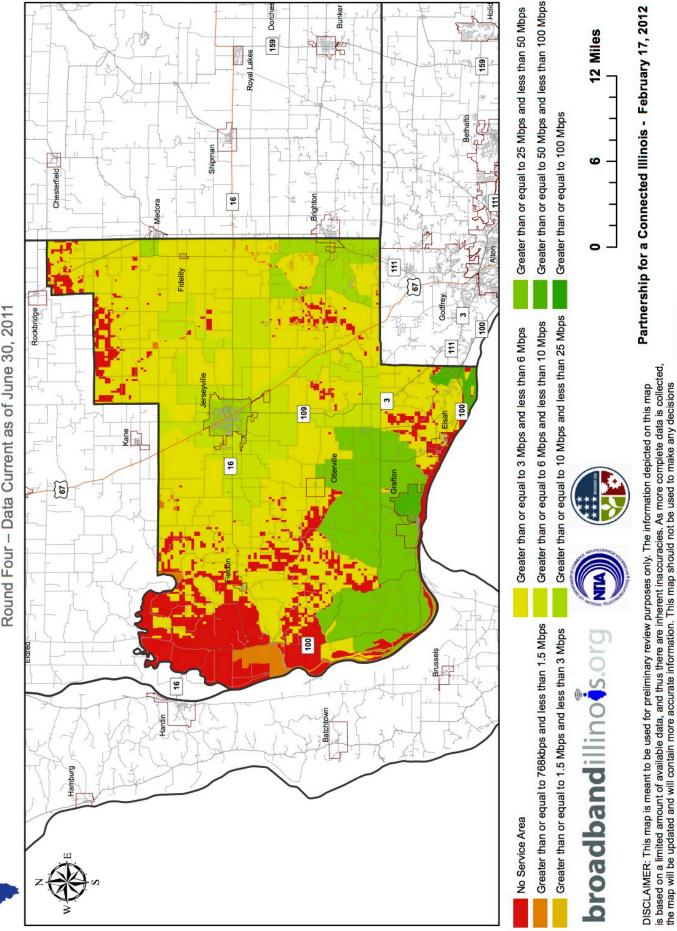
((((•



regarding the served, underserved, and not served areas. The NTIA definition of Broadband is greater than or equal to 768kbps at this time. DISCLAIMER: This map is meant to be used for preliminary review purposes only. The information depicted on this map is based on a limited amount of available data, and thus there are inherent inaccuracies. As more complete data is collected, the map will be updated and will contain more accurate information. This map should not be used to make any decisions



((((•

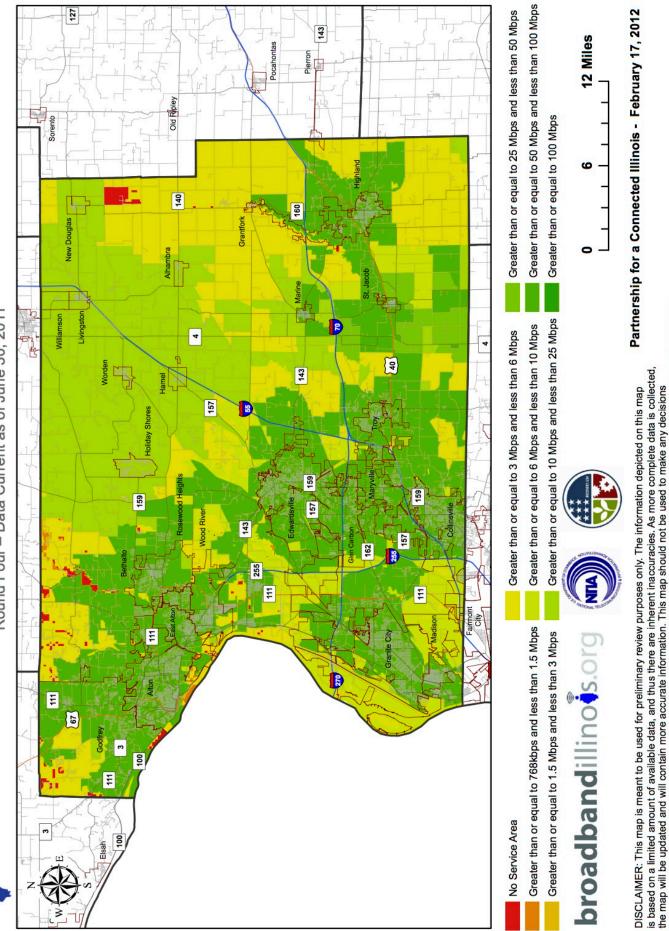


regarding the served, underserved, and not served areas. The NTIA definition of Broadband is greater than or equal to 768kbps at this time.

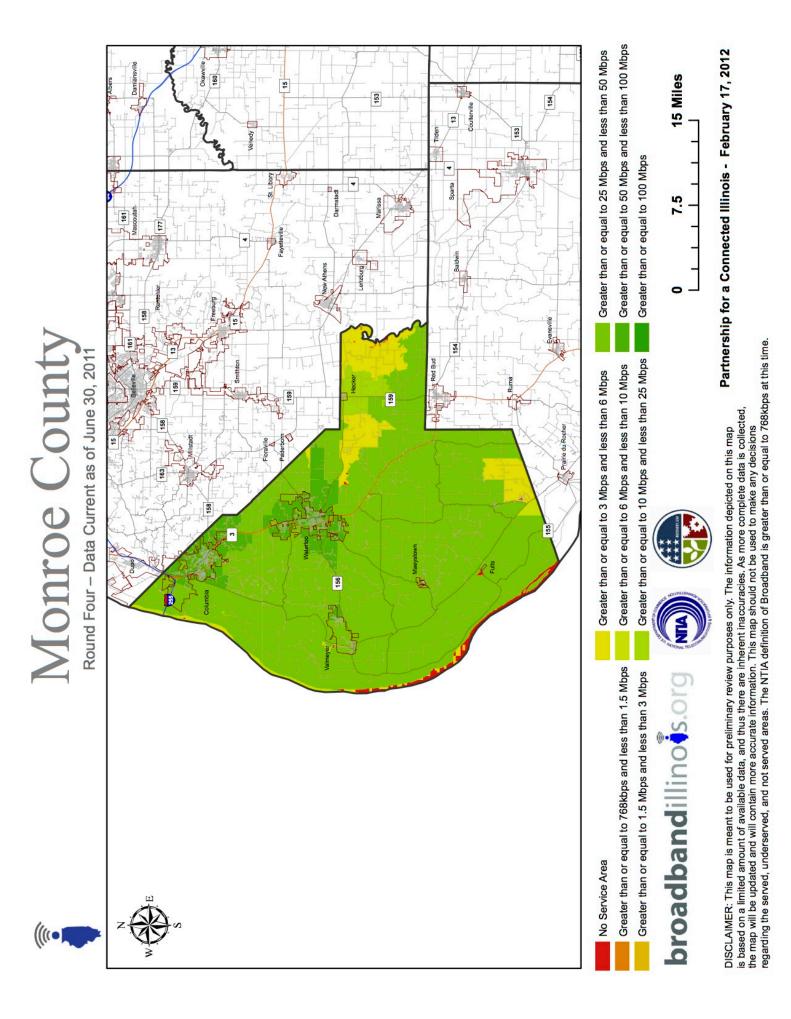
Madison County

((((•)

Round Four – Data Current as of June 30, 2011



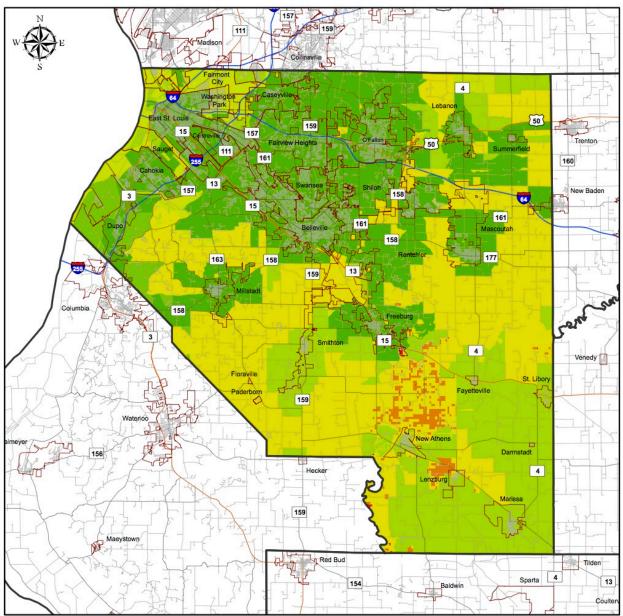
regarding the served, underserved, and not served areas. The NTIA definition of Broadband is greater than or equal to 768kbps at this time.





St. Clair County

Round Four - Data Current as of June 30, 2011



No Service Area

Greater than or equal to 768kbps and less than 1.5 Mbps
Greater than or equal to 1.5 Mbps and less than 3 Mbps
Greater than or equal to 3 Mbps and less than 6 Mbps
Greater than or equal to 6 Mbps and less than 10 Mbps

Greater than or equal to 10 Mbps and less than 25 Mbps Greater than or equal to 25 Mbps and less than 50 Mbps Greater than or equal to 50 Mbps and less than 100 Mbps Greater than or equal to 100 Mbps

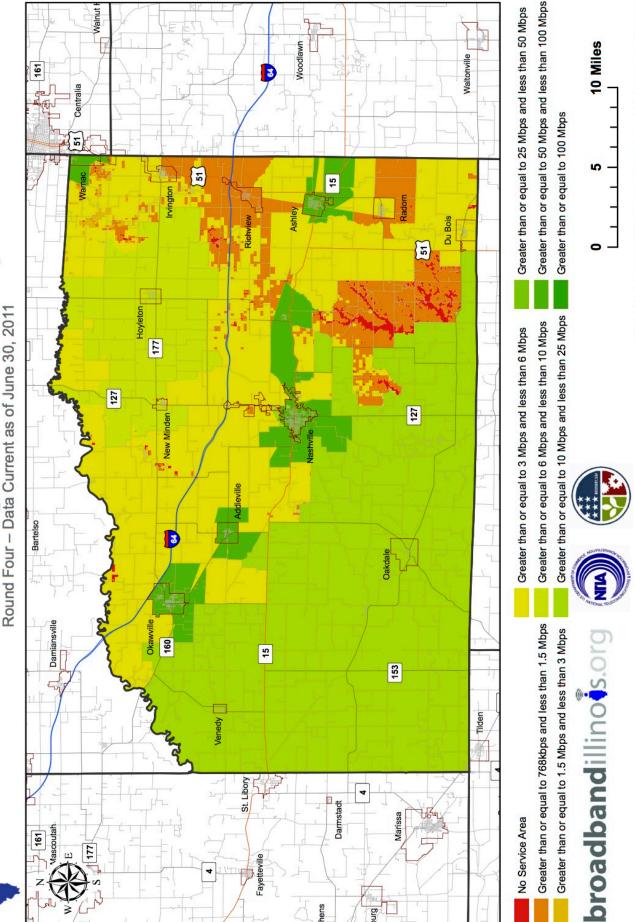
Partnership for a Connected Illinois - February 17, 2012







Washington County



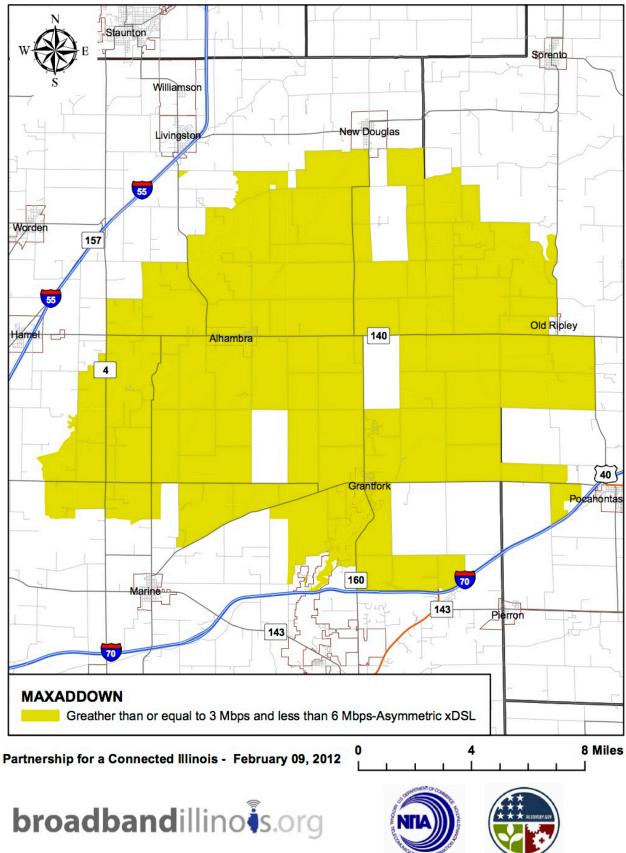
Partnership for a Connected Illinois - February 17, 2012 regarding the served, underserved, and not served areas. The NTIA definition of Broadband is greater than or equal to 768kbps at this time. DISCLAIMER: This map is meant to be used for preliminary review purposes only. The information depicted on this map is based on a limited amount of available data, and thus there are inherent inaccuracies. As more complete data is collected, the map will be updated and will contain more accurate information. This map should not be used to make any decisions

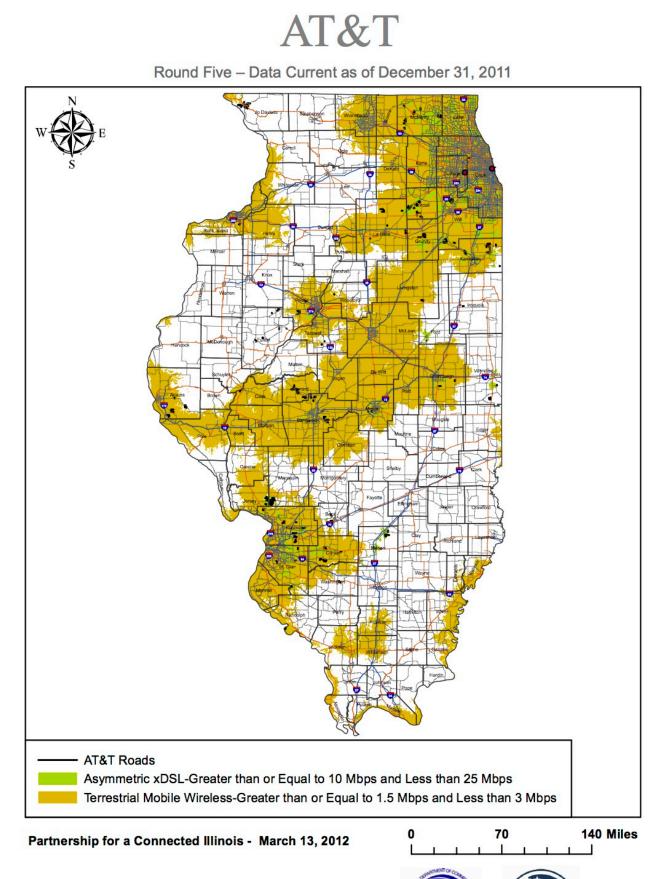
PROVNAME	Tech	Bond	Calhoun	Clinton	Jersey	Madison	Monroe	St. Clair	St. Clair Washington
A-G Long Distance, Inc.	DSL	×				×			
AT&T Mobility	Mobile	×	×	×	×	×	×	×	×
Cass Communications Management	Cable				×				
Charter Communications	Cable			×	×	×	×	×	×
Clearwave Communications	DSL							×	×
Egyptian Internet Service	Wireless			×			×	×	×
Egyptian Telephone Cooperative	DSL			×			×	×	×
Frontier Communications	DSL	×	×	×	×	×	×	×	×
Grafton Telephone Company	DSL		×		×				
Harrisonville Telephone Company	DSL						×	×	
Harrisonville Telephone Company	Fiber						×		
Harrisonville Telephone Company	Wireless						×	×	×
Hofnet Communications	Wireless	×							
Home Telephone Co.	DSL					×		×	
Illinois Bell Telephone Company	DSL	×		×	×	×	×	×	×
Illinois Rural Electric Cooperative	Wireless		×		×				
KeyOn Communications	Wireless					×			
Leap Wireless International	Mobile			×	×	×	×	×	
Madison Communications Company	Cable					×			
Madison Telephone Company, Inc.	DSL					×			
Mediacom Illinois LLC	Cable						×	×	×
Mount Vernon.net	Wireless								×
Netwitz Internet Services	Wireless			×					×
Norcom 2000	Wireless			×				×	×
Rural Comm Internet	Wireless	×							
Sprint Nextel	Mobile	×	×	×	×	×	×	×	×
T-Mobile	Mobile	×		×	×	×	×	×	×
Telecommunications Management	Cable	×						×	
Tincans Wireless	Wireless	×		×					
Verizon Communications	Mobile	×		×	×	×	×	×	×
Wisper ISP	Wireless	×	×	×	×	×	×	×	×



Alhambra Grantfork Telephone Company

Round Four - Data Current as of June 30, 2011



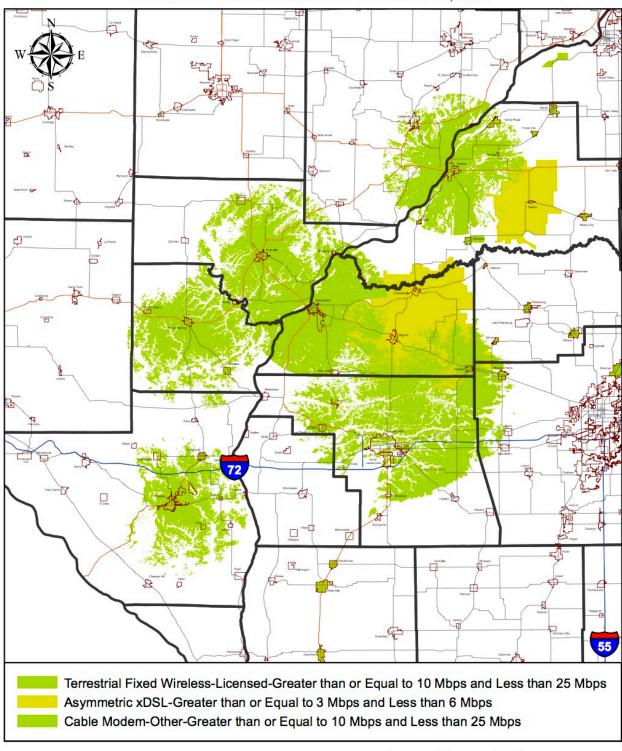


broadbandillino s.org



Cass Communications

Round Five - Data Current as of December 31, 2011



Partnership for a Connected Illinois - March 15, 2012

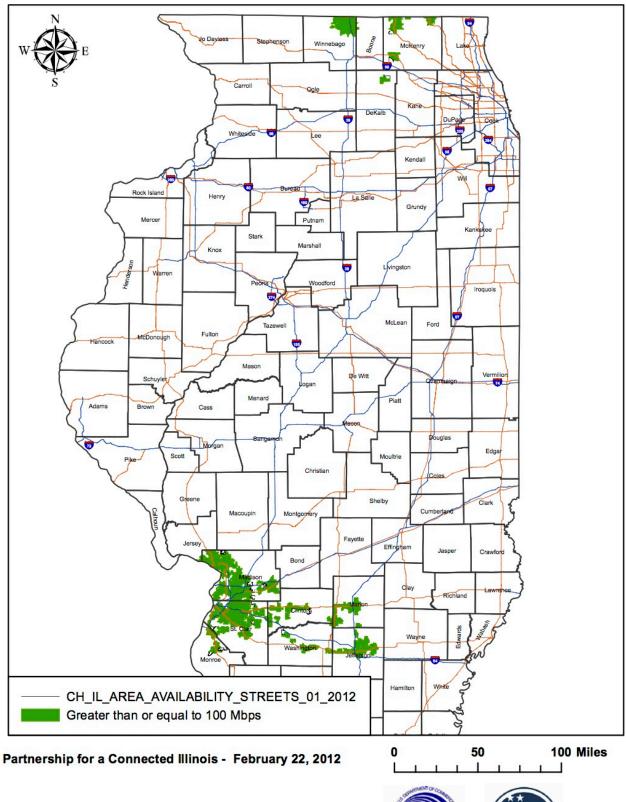
0 10 20 Miles





Charter Communications Inc.

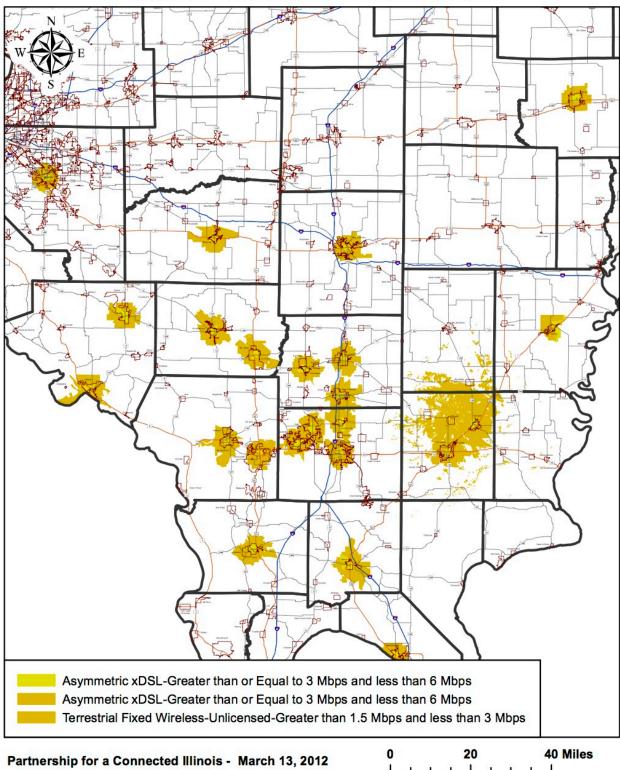
Round Five - Data Current as of December 31, 2011



broadbandillino s.org

Clearwave Communications, LLC

Round Five – Data Current as of December 31, 2011

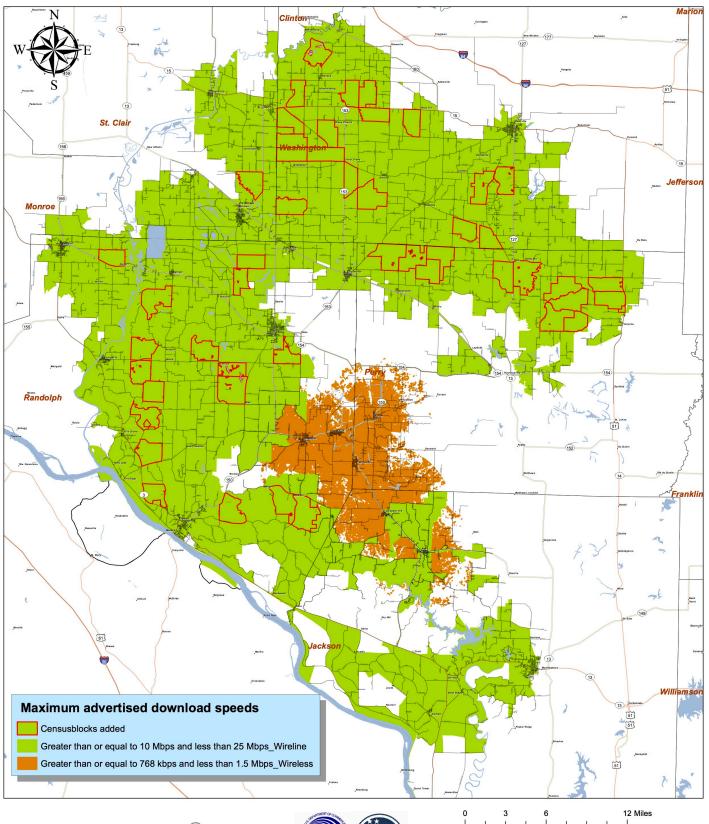








Egyptian Internet Service

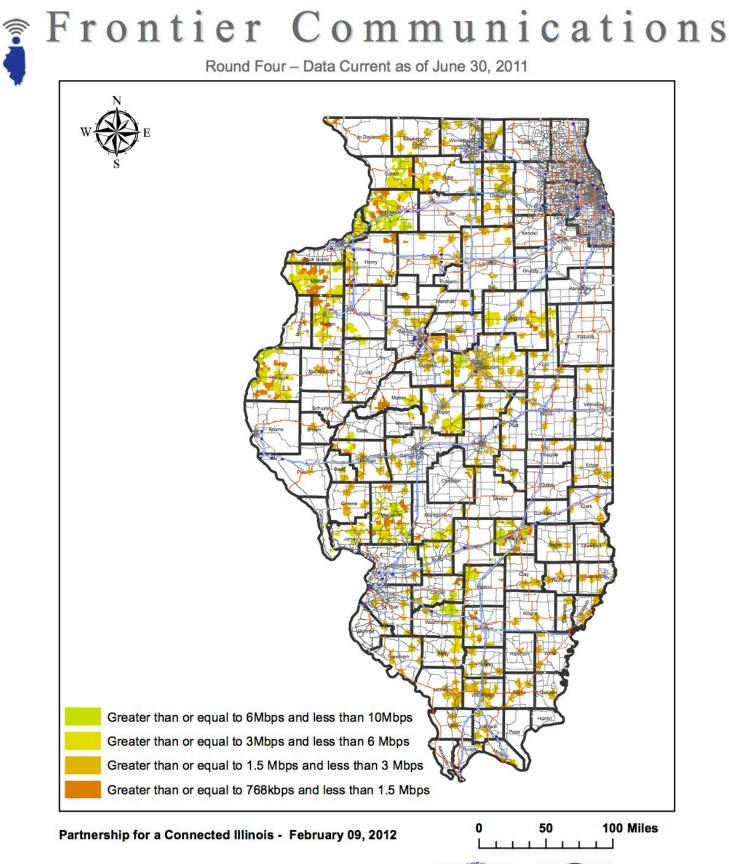






This map was created by Ruben Clark, GISP Partnership for a Connected Illinois

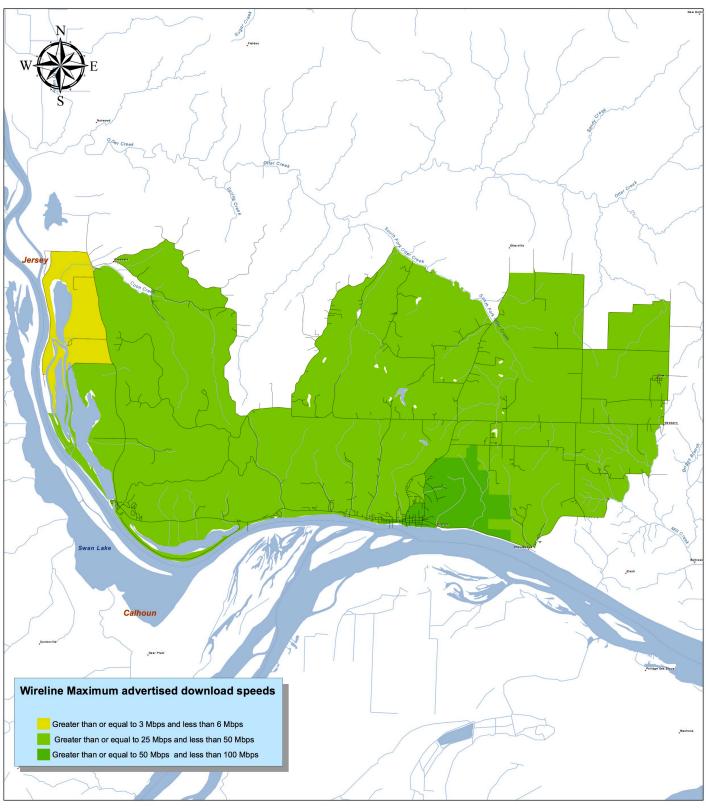
This map is meant to be used for preliminary review purposes only. The formation depicted on this map is bead on a limited amount of available late, and thus there are inherent insecurates. As more complete data is collected, the map will be updated and will contain more accurate information. This map includ not be used to make any decisions in regards to the served,



broadbandillino s.org



Grafton Telephone Company







0 0.5 1 2 Miles

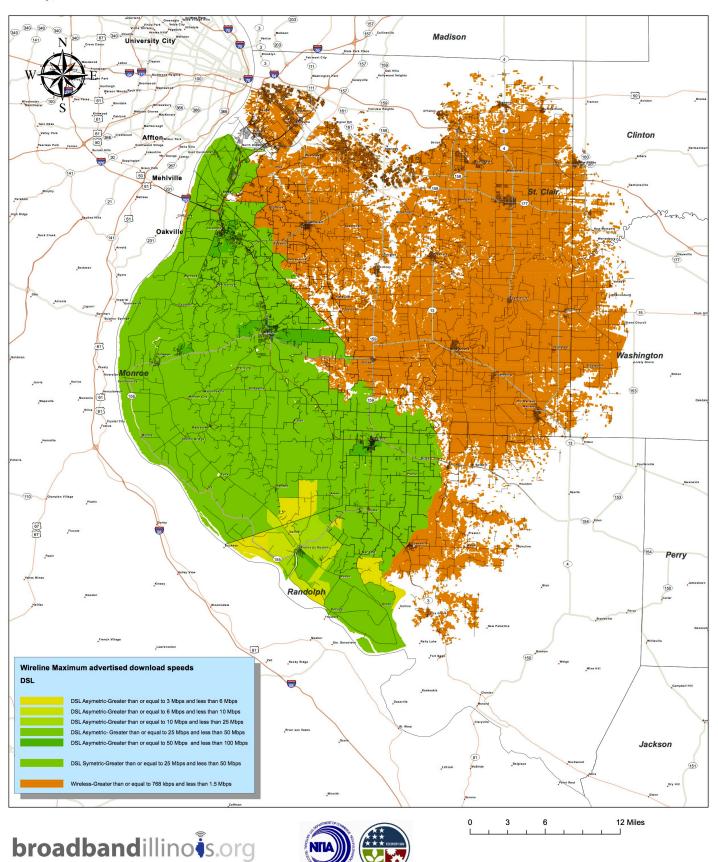
This map was created by Ruben Clark, GISP Partnership for a Connected Illinois

This map is meant to be used for preliminary review purposes only. The information depicted on this map is based on a limited amount of available data, and thus there are inherent inaccuracies. As more complete data is collected, the map will be updated and will contain more accurate information. This map should not be used to make any decisions in regards to the served.

This map should not be used to make any decisions in regards to the served, The NTIA definition of Broadband is greater than or equal to underserved, and not served areas at this time Data Verification Map



Harrisonville Telephone Company



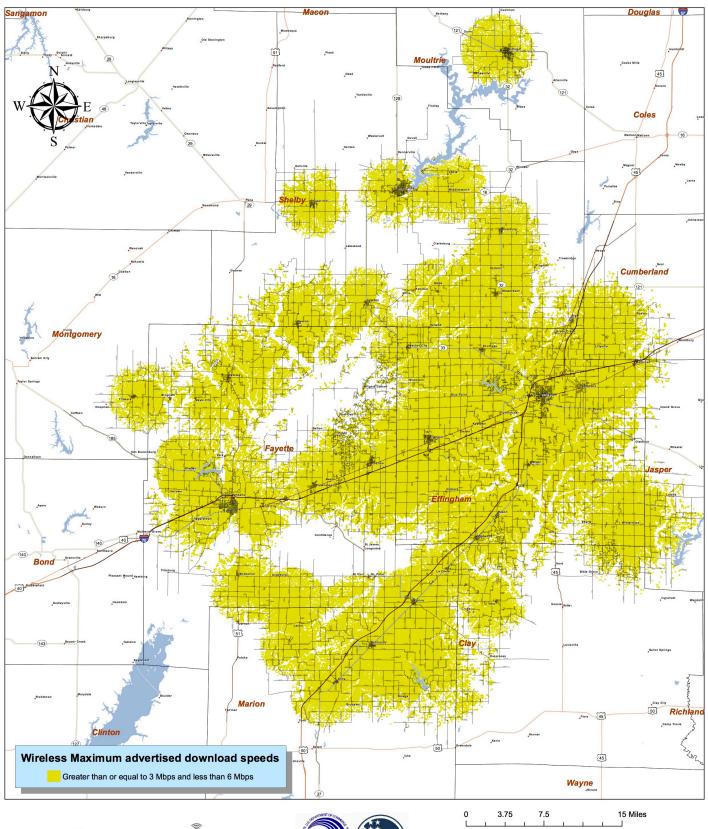
DISCLAMER This may is meant to be used for preliminary review purposes only. The information depicted on this map is based on a limited amount of available data, and thus there are interent inaccuracies. As more complete data is collected, the may will be ucdated and will contain more source information.

This map should not be used to make any decisions in regards to the served, * The NTIA definition of Broadband is greater than or equal to underserved, and not served areas at this tim Data Verification Map

This map was created by Ruben Clark, GISP Partnership for a Connected Illinois



Hofnet Communications







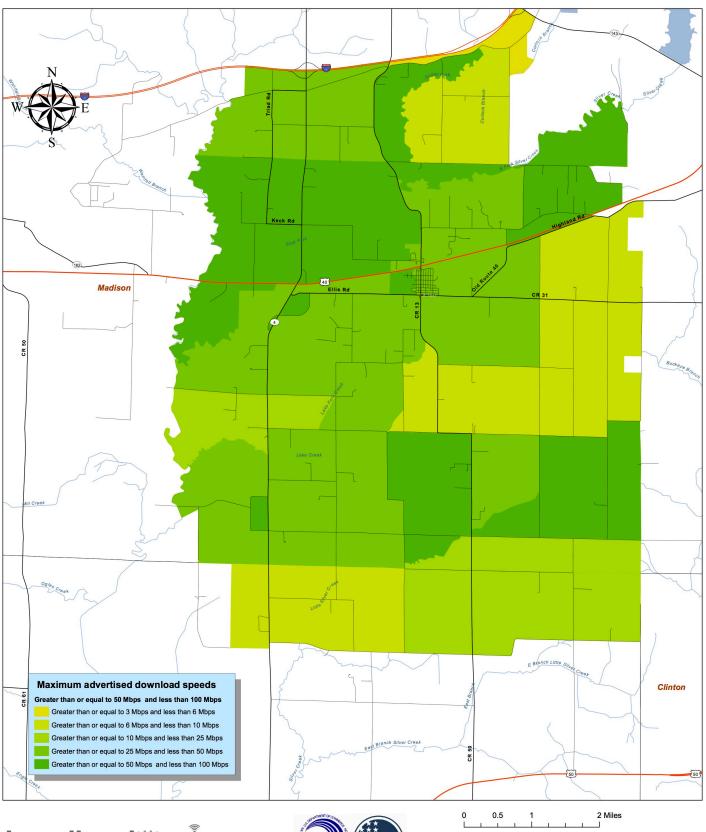
This map was created by Ruben Clark, GISP Partnership for a Connected Illinois

This map is meant to be used for preliminary review purposes only. The information depicted on this map is based on a limited amount of available data, and thus there are inherent inaccuracies. As more ocmplete data is collected, the map will be updated and will contain more accurate information. This map should not be used to make any decisions in negrads to the served,

Data Verification Map



Home Telephone Company



broadbandillino s.org



This map was created by Ruben Clark, GISP Partnership for a Connected Illinois

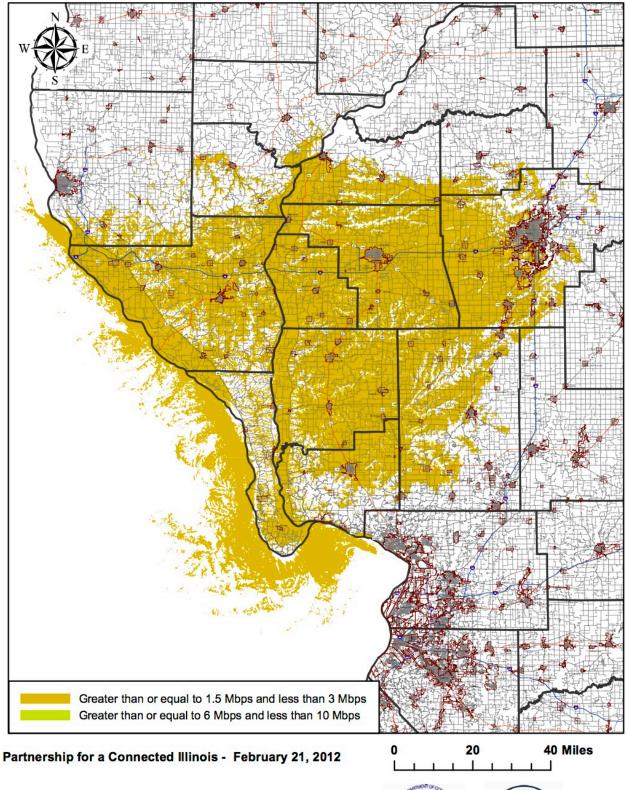
This map is meant to be used for preliminary review purposes only. The information depicted on this map is based on a limited amount of available data, and thus there are inherent inaccuracise. As more complete data is collected, the map will be updated and will contain more accurate information. This map should not be used to make any decisions in regarks to the served,

his map should not be used to make any decisions in regards to the served, The NTIA definition of Broadband is greater than or equal to underserved, and not served areas at this ti Data Verification Map



Illionis Rural Electric Co-op Wireless

Round Four - Data Current as of June 30, 2011

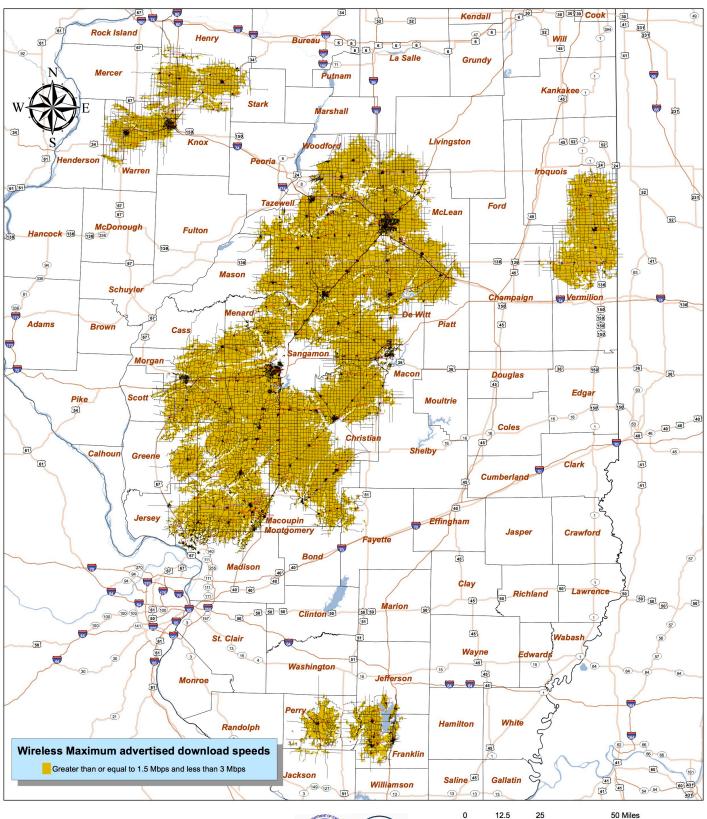


broadbandillino s.org





KeyOn Communications, Inc



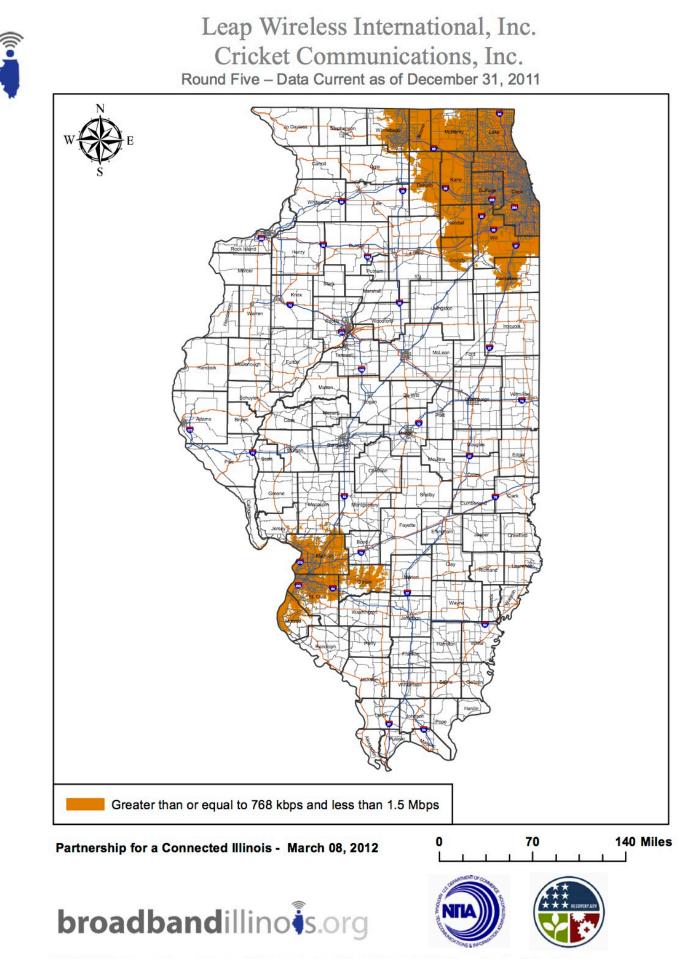


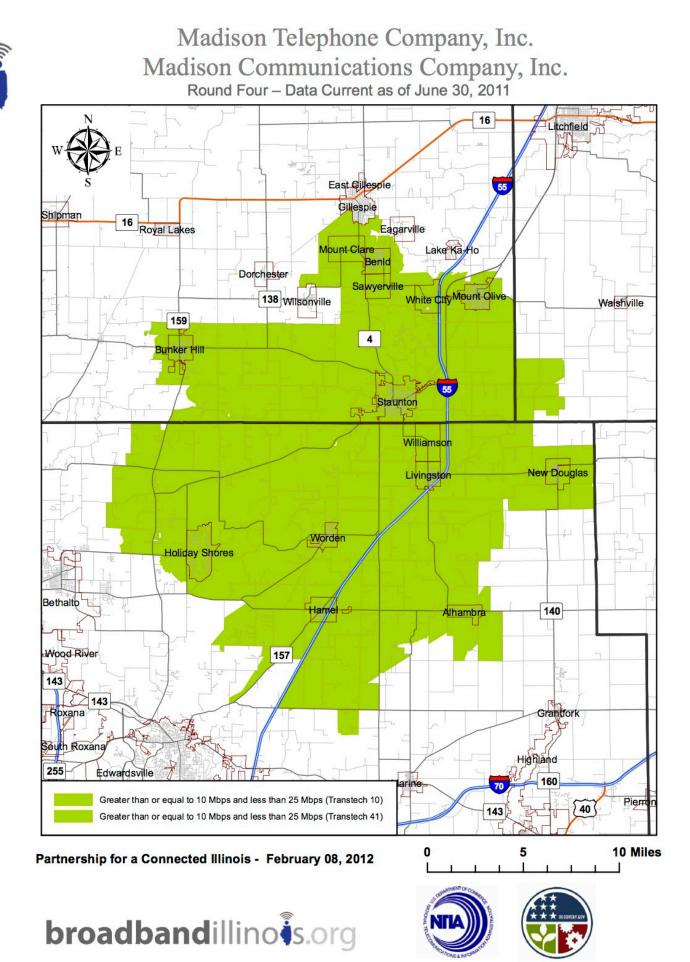


This map was created by Ruben Clark, GISP Partnership for a Connected Illinois

ListLinker. This map is meant to be used for preliminary review purposes only. The information depicted on this map is based on a limited amount of available data, and thus there are inherent inaccuracies. As more complete data is collected, the map will be updated and will contain more accurate information. This map should not be used to make any decisions in regards to the served,

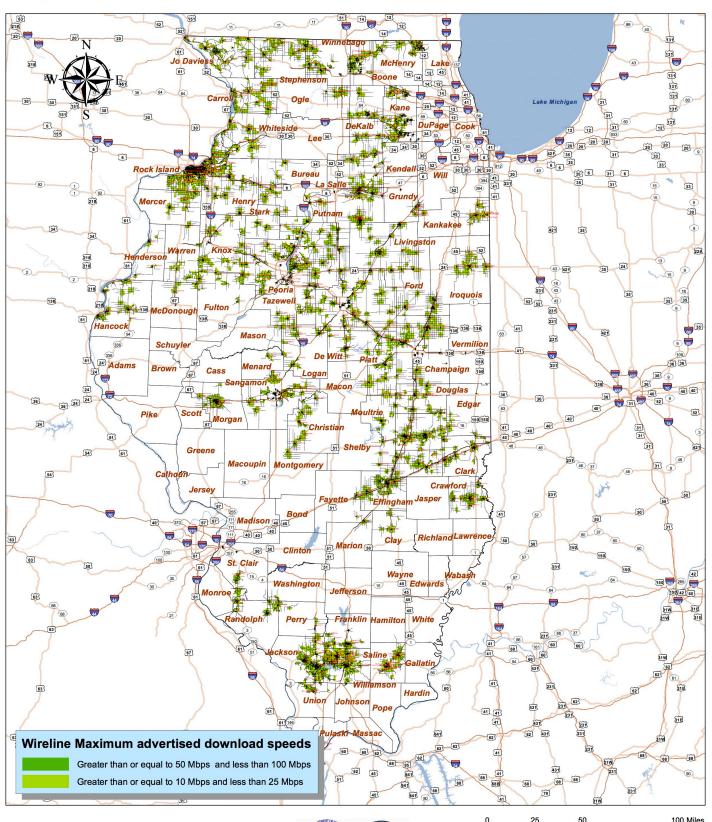
Ins map should not be used to make any decisions in regards to the served, * The NTIA definition of Broadband is greater than or equal to underserved, and not served areas at this tim Data Verification Map







Mediacom Communications Corporation







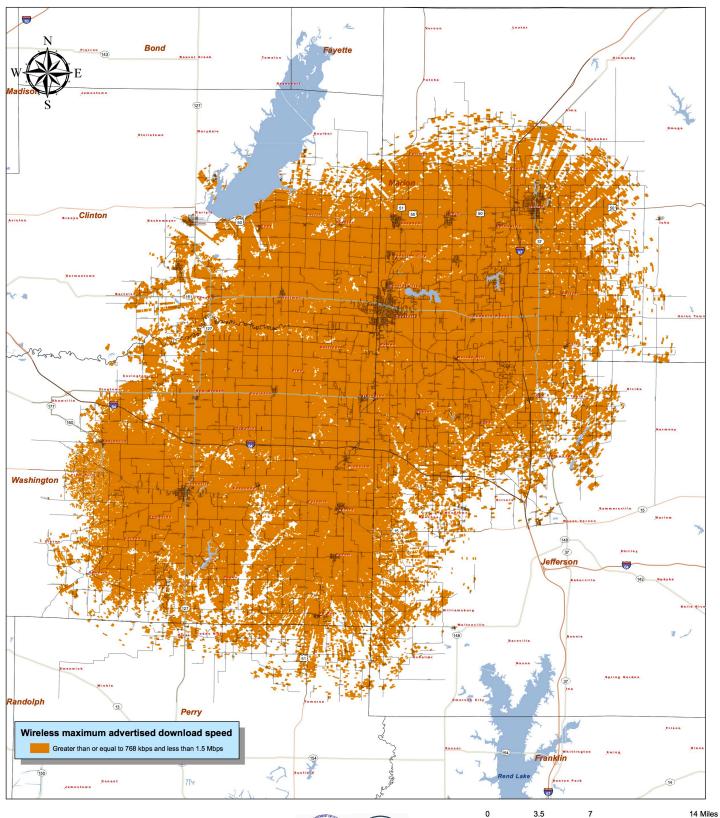
This map was created by Ruben Clark, GISP Partnership for a Connected Illinois

LinsULMMER This map is meant to be used for preliminary review purposes only. The information depicted on this map is based on a limited amount of available data, and thus there are inherent inaccuracies. As more completed data is collected, the map will be updated and will contain more accurate information. This map should not be used to make any decision in regards to the served,

Data Verification Map -



Netwitz Internet Services, Inc.



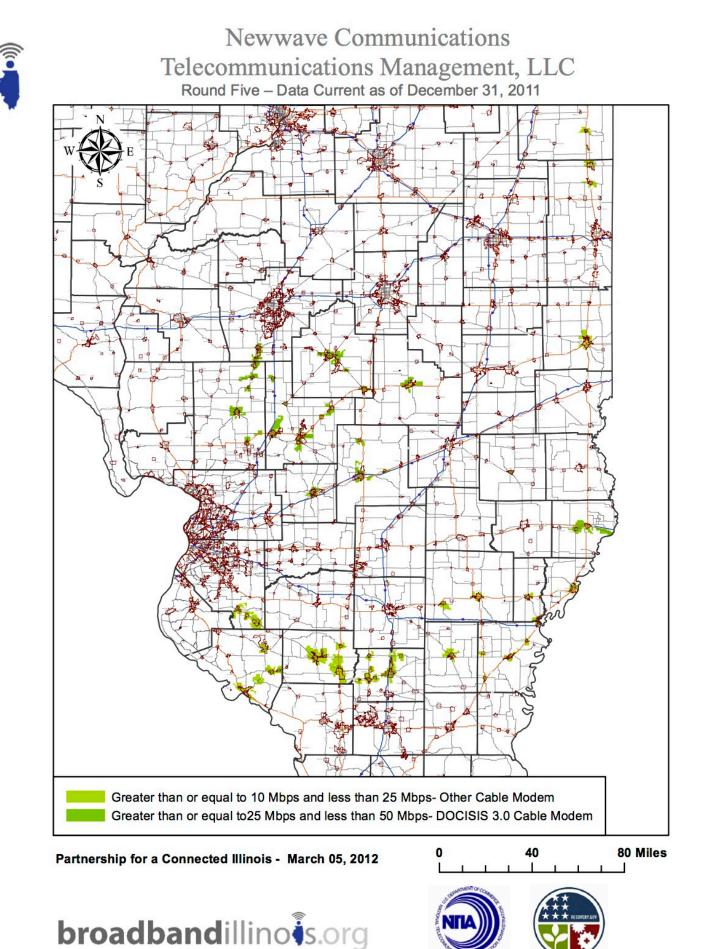




This map was created by Ruben Clark, GISP Partnership for a Connected Illinois

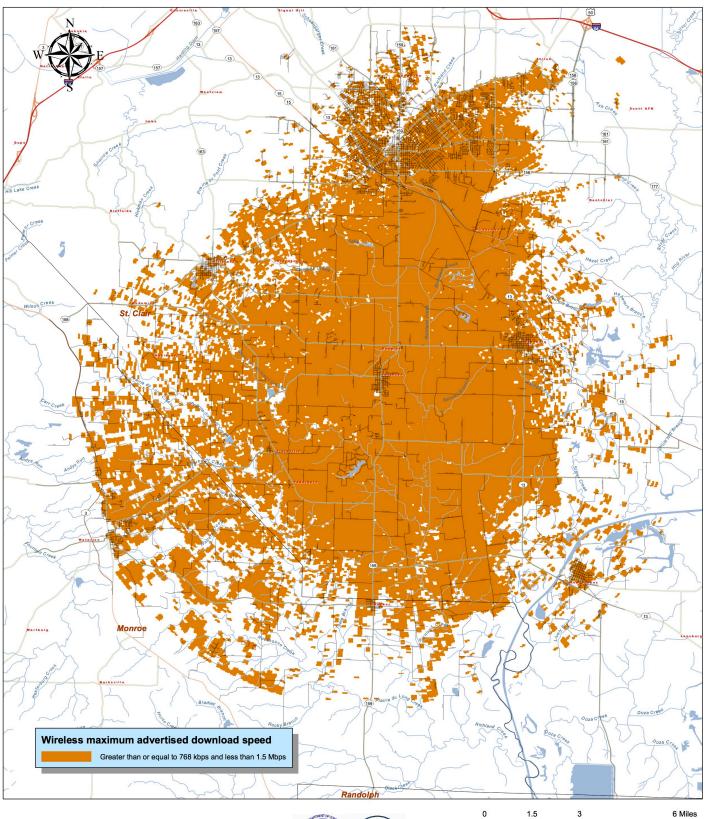
DISULMMEN This map is meant to be used for preliminary review purposes only. The information depicted on this map is based on a limited amount of available data, and thus there are inherent inaccuracies. As amore complete data is collected, the map will be updated and will contain more accurate information. This map should no be used to make any decision in regards to the served.

Data Verification Map -





NORCOM 2000 INC







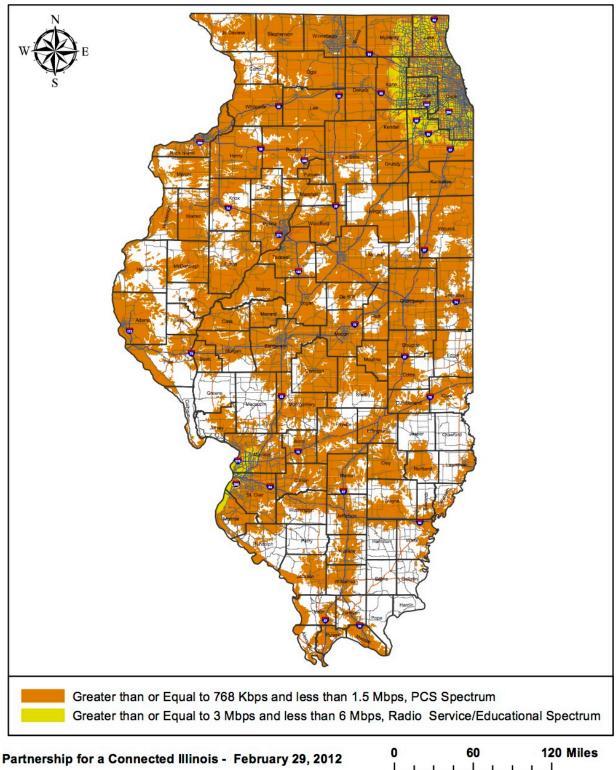
This map was created by Ruben Clark, GISP Partnership for a Connected Illinois

Data Verification Map -



Sprint Nextel Corporation

Round Five - Data Current as of December 31, 2011

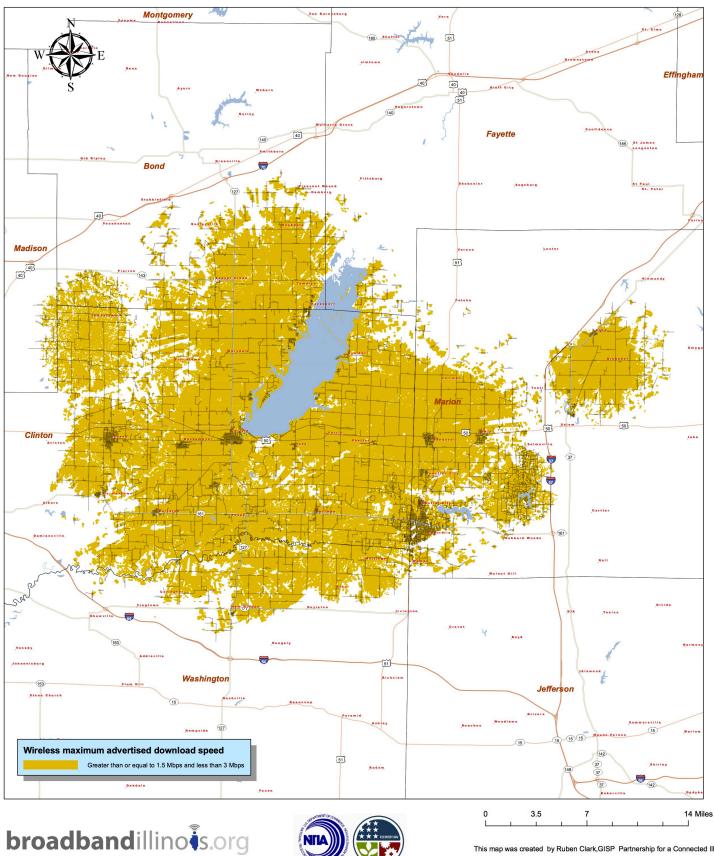


broadbandillino s.org



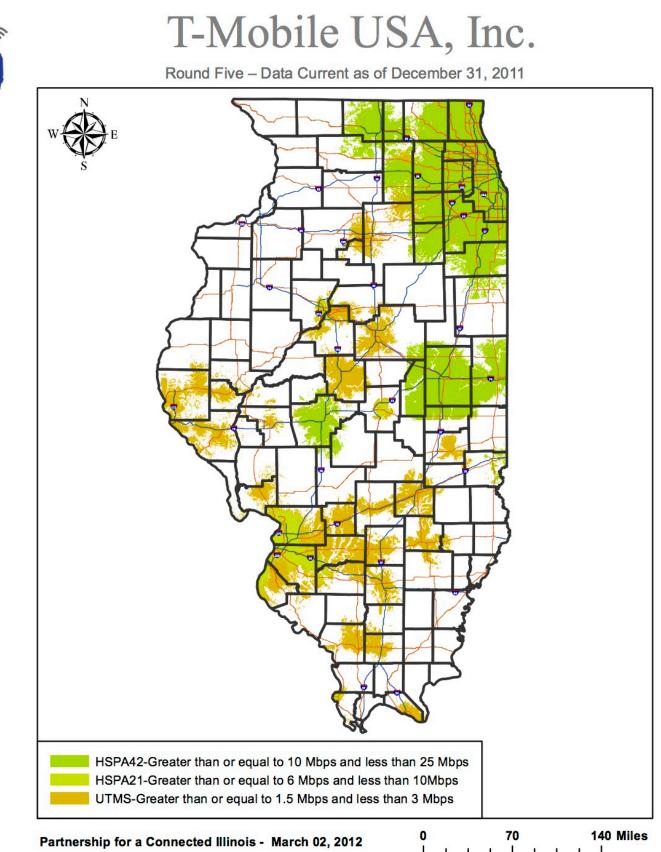


Tincans Wireless Internet



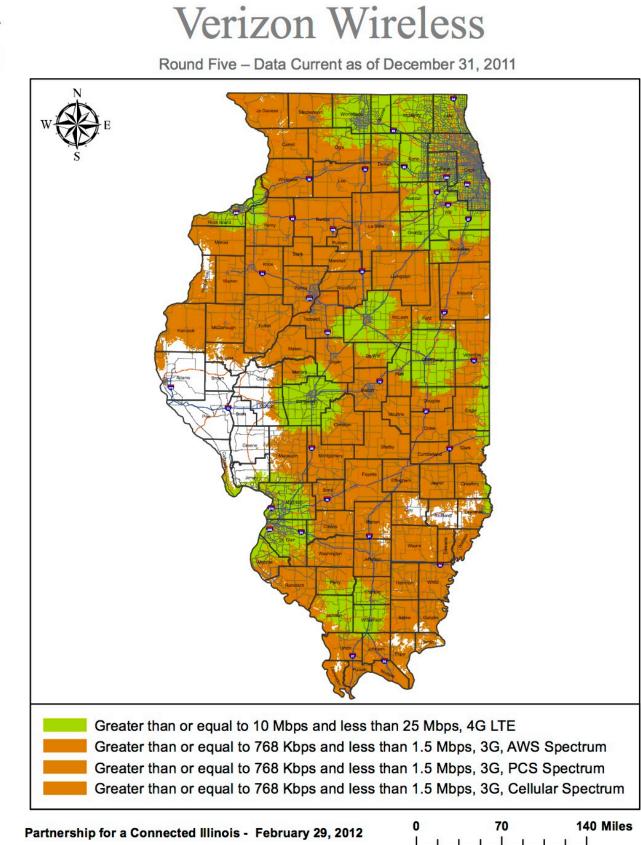
This map was created by Ruben Clark, GISP Partnership for a Connected Illinois

Data Verification Map -




broadbandillino s.org

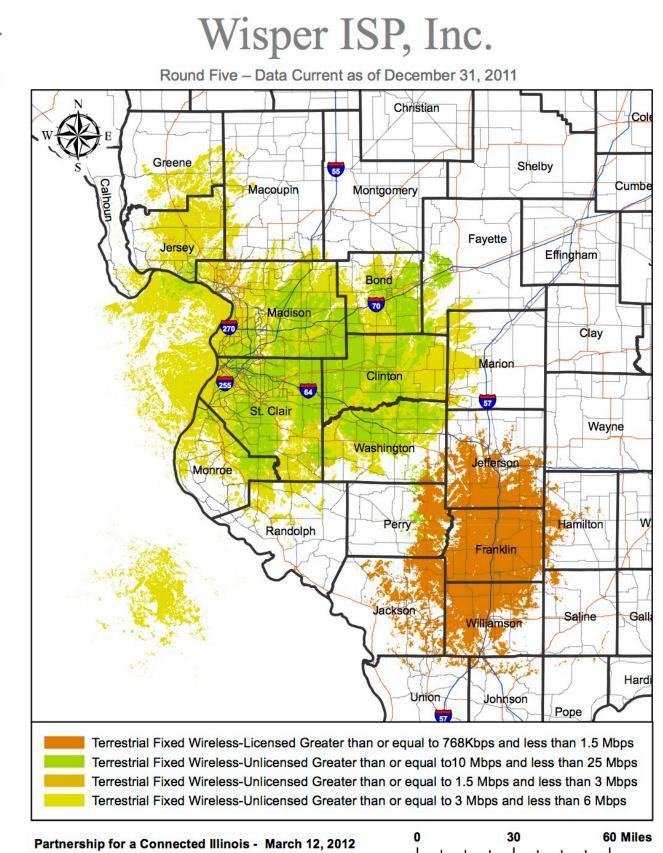








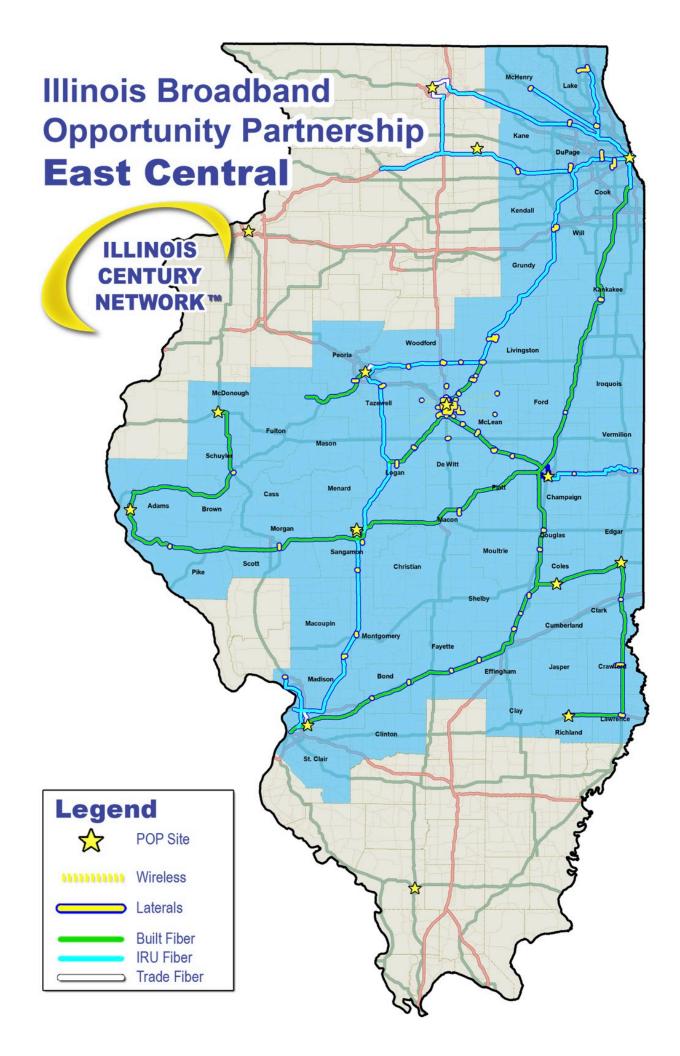
DISCLAIMER: This map is meant to be used for preliminary review purposes only. The information depicted on this map is based on a limited amount of available data, and thus there are inherent inaccuracies. As more complete data is collected, the map will be updated and will contain more accurate information. This map should not be used to make any decisions regarding the served, underserved, and not served areas. The NTIA definition of Broadband is greater than or equal to 768kbps at this time.



broadbandillino s.org



DISCLAIMER: This map is meant to be used for preliminary review purposes only. The information depicted on this map is based on a limited amount of available data, and thus there are inherent inaccuracies. As more complete data is collected, the map will be updated and will contain more accurate information. This map should not be used to make any decisions regarding the served, underserved, and not served areas. The NTIA definition of Broadband is greater than or equal to 768kbps at this time.





LTC/RTC COMPARISON OF RESPONSIBILITIES

Π

III

Mars

Wo

Christian

Montgom

Washingt

V

St. Clai

Ι

Clark

Grun

IV

Shelby

VI

Franklin

Type of Service		RTC(ICN)	LTC
Local Area Network consultations	and building surveys		Х
E-mail addresses			Х
Web page hosting			Х
Domain Name Services	<u></u>	Х	
IP Addresses	/	Х	
ICN connectivity consultation		Х	
ICN connection installation and tr	oubleshooting	Х	
Ongoing ICN connection monitor	ing and support	Х	

In the early days of ISBE's LincOn network, the LTCs played a major role in network deployment and maintenance. The ICN constituency is much broader in scope than LincOn and includes public and private colleges and universities, public libraries, and other local entities that provide services to Illinois citizens. With the creation of the ICN Regional Technology Centers (RTC), the LTCs can once again concentrate on assisting K12 districts and schools with their own internal networking and technology deployment. Other services that the LTCs have historically provided such as email and web space will still be provided by the LTCs or the ROE offices that administer them. Only the LincOn or ICN networking backbone functions are being moved to the RTCs. Email and web hosting services will continue to be provided by either the LTC or the ROE offices that administer them.

A public school contacts their RTC to report an Internet access problem, the RTC will determine if the network problem is part of the backbone or internal to the school's network. If it is internal to the school, the LTC for that school should be contacted concerning the problem.

REGIONAL TECHNOLOGY CENTERS



Region I

James R. Thompson Center 100 W. Randolph, Suite 3-375 Chicago, IL 60601-3219

Region II

CMS Suburban North 9511 Harrison St. Suite S-205 Des Plaines, IL 60016

Region III 1500 West Sullivan Road, B205 Aurora, IL 60506

Region IV 202 N Schuyler Ave. Suite 204 Kankakee, IL 60901

Region V 1001 West 23rd Street Sterling, IL 61081

Region VI 211 B SW Adams St. Peoria, IL 61602

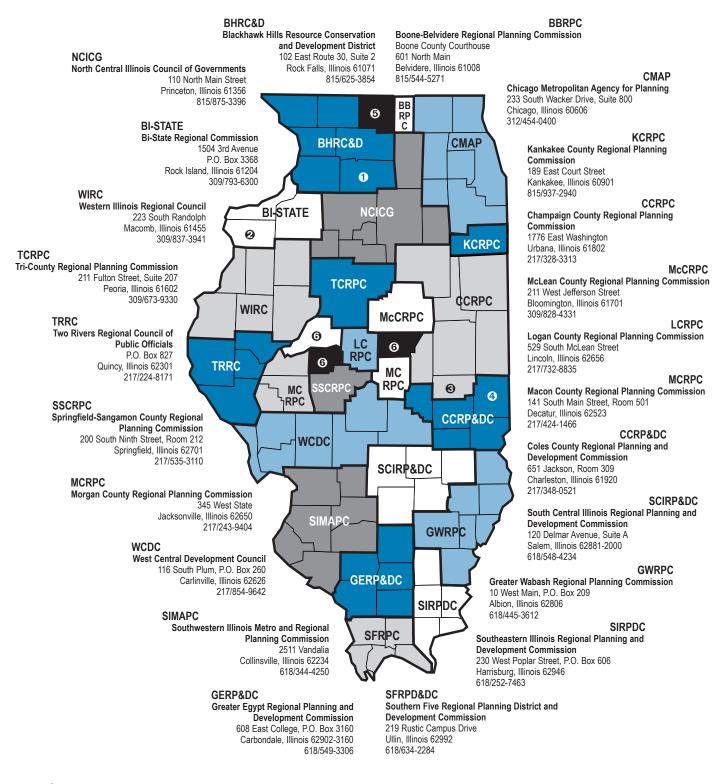
Region VII Parkland College 2400 West Bradley Ave, Rm X132 Champaign, IL 61821-1899

Region VIII 404 Broadway, Suite 26 Highland, IL 62249

Region IX Dunn-Richmond EDC 150 E Pleasant Hill Rd. Room 159, Box 17 Carbondale, IL 62903



Illinois Regional Planning Agencies



• North Central Illinois Council of Governments (NCICG) provides contractual services to Lee County within BHRC&D.

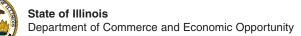
2 Majority of services to Mercer County provided by Bi-State Regional Commission. Solid waste planning and secondary services provided by WIRC.

O coles County Regional Planning and Development Commission (CCRP&DC) provides secondary contractual services to Douglas County within CCRPC.

Champaign County Regional Planning Commission (CCRPC) provides secondary contractual services to Edgar County within CCRP&DC.

G Winnebago County has a Planning and Economic Development Department.

6 Mason County, Menard County and DeWitt County have no designated regional planning commission.





Office of Regional Outreach

WEST CENTRAL REGION Salvador Garza Senior Account Manager

(309) 343-1243 Cell: (309) 259-0171 Salvador.Garza@illinois.gov 821 West Main Street Galesburg, IL 61401 Macomb Office: West II Bus & Tech Center, 510 N. Pearl St. Suite 700 Macomb, IL 61455

Jacqui Bevelheimer

Account Manager (217) 221-2521 Cell: (217) 622-7159 Jacqui.Bevelheimer@illinois.gov 301 Oak St. 5th Floor - Suite 5 Quincy, IL 62301

NORTHWEST REGION

Teresa Kurtenbach Region Manager (309) 757-9484 Cell: (309) 265-3214 Teresa.Kurtenbach@Illinois.gov 622 19th Street Moline, IL 61265

Lee Trotter Account Manager (309) 596-4027

Cell: (309) 582-4090 Lee.Trotter@illinois.gov 1305 – 17th Avenue Viola, IL 61486

NORTHERN STATELINE REGION Jeff Polsean

Region Manager (815) 967-3871 Cell: (815) 218-3158 Jeff.Polsean@illinois.gov 200 S. Wyman St. Suite 164 Rockford, IL 61101

John Duncan Account Manager Cell: (815) 978-3853 John.Duncan@illinois.gov 200 S. Wyman St. Suite 164 Rockford, IL 61101

NORTHEAST REGION

Robert Anderson Jr. Region Manager (312) 814-7129 Cell: (815) 721-3543 Robert.Anderson@illinois.gov 100 W. Randolph, Ste 3-400 Chicago, IL 60601-3219

Antonio Baxton Economic Development Manager Cell: (773) 951-8542 Antonio.Baxton@illinois.gov 1904 W. 174 Street East Hazel Crest, IL 60429

Michelle Michals Senior Account Manager (630) 844-6653 Cell: (312) 636-4555 Michelle.Michals@illinois.gov 43 West Galena Blvd Aurora, IL 60506

Joseph McKeown Senior Account Manager (312) 814-1457 Cell: (312) 497-1823 Joseph.McKeown@illinois.gov 28055 N. Ashley Circle Libertyville, IL 60048

Edward Piatt Senior Account Manager (815) 935-0661 Cell: (312) 636-0739 Ed.Piatt@illinois.gov Bradley Bourbonnais Reg. Chamber Commerce 1690 Newtowne Drive Bourbonnais, IL 60914

EAST CENTRAL REGION Paul Faraci Interim Region Manager

Senior Account Manager (217) 278-5851 Cell: (217) 840-5899 Paul.Faraci@illinois.gov 1307 N. Mattis Champaign, IL 61821

SOUTHEAST REGION Vacant

Contact these Regional Managers for the following counties: • East Central Region:

- Moultrie, Coles, Cumberland, Edgar, Clark
- Southern Region: Effingham, Jasper, Crawford, Clay, Richland, Lawrence
- Southwest Region: Fayette and Marion

SOUTHERN REGION Larry Woolard Region Manager (618) 993-7228 Cell: (618) 214-4328 Larry.Woolard@illinois.gov 2309 W. Main St., Ste 124 Marion, IL 62959

Kim Watson

Senior Account Manager (618) 993-7630 Cell: (618) 889-6731 Kim.Watson@illinois.gov 2309 W. Main St., Ste 124 Marion, IL 62959



Warren Ribley Director

Amy Martin

Acting Deputy Director Office of Regional Outreach (217) 785-3948 Cell: (217) 836-8847 Amy.Martin@illinois.gov

NORTH CENTRAL REGION John Whalen

Region Manager (309) 663-7528 Cell: (309) 830-8458 John.Whalen@illinois.gov 3201 CIRA Drive, Suite 203 Bloomington, IL 61704

Anthony Rolando

Senior Account Manager (309) 647-5896 Cell: (309) 338-4191 Anthony.Rolando@illinois.gov 2 North Main Street, 1st Floor, City Hall Canton, IL 61520 Peoria Office: 100 SW Water St. Peoria, IL 61602-1329

CENTRAL REGION Jeff Torricelli

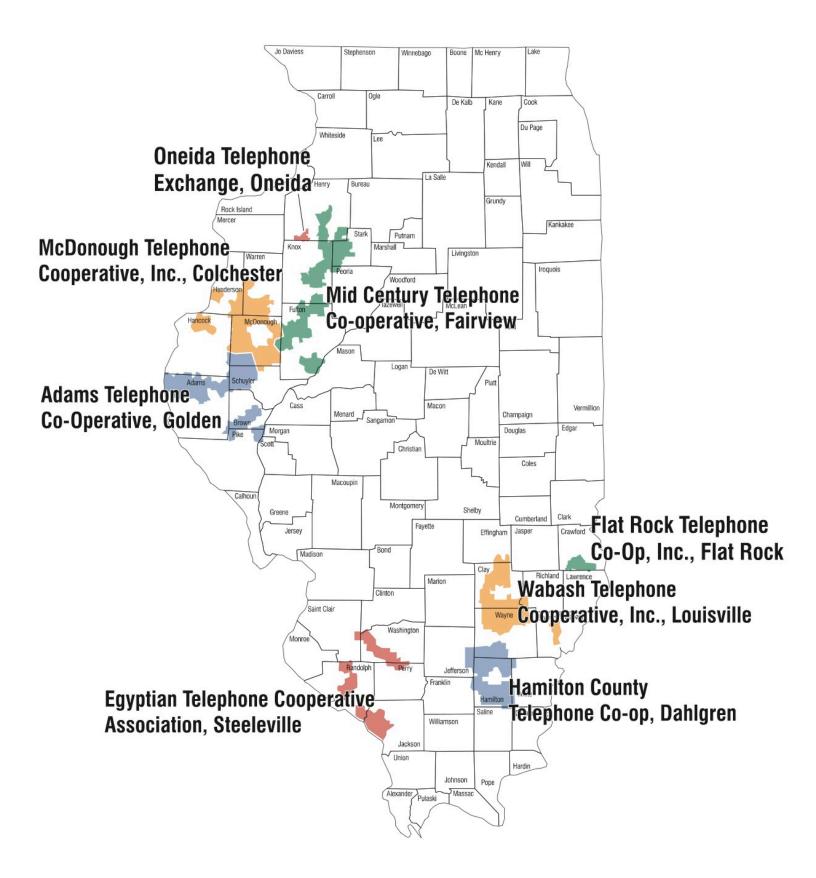
Senior Advisor to the Director on Policy and Economic Development (217) 782-6743 Cell: (217) 836-4814 Jeff.Torricelli@illinois.gov 500 E. Monroe Street Springfield, IL 62701



IRHN 11-2-11

Oneida	IFININ II-2-11 Befort Williams Bay Paddo	ck Lake Pleasant Prairie
Manchester Dyersville Dubuq	uen Hazen ¹¹ South Wayne W S C O N S N Befort Williams Bay Paddo Green Galern Waren Dilect Durand Rockton Mathematica Shaan Alden 1 Lena Dinota Rockton Mathematica Round Lak	2 173 Antioch Zion
13 Delhi 136 Farley Ryan Hopkinton	61 Dekota Dekota Park Round Lak	e Beach
Central 151 Cascade	61 Otter Creek Bellevie Loran, Pearl of 20 Creek Bellevie Loran, Pearl of 20 Rockford 20 Crystal Lake	Grayslake ²² Park City Libertyville ² Lake Forest Fox River Grave, Highland Park ² Wheeling, Jorthbrook Lake Michigan Jorn Heights, Wilmette
City Scotch Clay Mill Alburnett Grove Clay Mill Anamosa Onslow	S Green Island Mount Shannon Byron Monoe Control Control Valley Algonquin	Wheeling Northbrook Lake Michigan
Marion Oxford 64	Maquoketa Sabular Genoa Artin Imar Preston Miles 84 Chadwick Rola Marthanis 39 Sycamore Elgi	ton Heights Wilneste 59 Schaumburg
Mount Vernon Los		
Swisher Clarence Grand Mou	und Clinton Batavia	
North Liberty Tipton	tk View Prophetry Vindon Among Sugar Grove Boil	ngbroots, Oak Lawn, Dotton, Cont
lowa City 80	alcott Millotton Port Byron P	ngbroog Oak Lawn ^{d o} salumet meoville ^d 171 Harvey ^d Con Gary <u>gal</u> Joliet Orland Hartmond o Hobart
Sharon Center West Durant Dave	nport, Bettendorf 92 Vallut, Ohio Mendota Letand	Joliet Orland Hammond 80 Hobart
		A 53 Park Forest
1 218 Fruitland Edgington	Atkinson Daizell	
Washington Ainsworth 61	Cambridge Tiskilwa Depue Oglesby Opica Grand Ridge Coal Cit	V Browned
Wayland Wapello Oakville	Bradford 20 Bradford 20	
Mount Mediapolis York	Alexis Contario Volució Wyoming Lacon 17 Reading Streator	
34 New London	164 Galesburg Chillicothe Toluca Odell	Clifton Chebanse Banacalast
Gladstone		6 45 52 Cullom 57 Brook
West Burlington Stronghu Point Denmark Rosevill	Urst London Heights Cruger El Paso	Chatsworth Gilman Watseka Kentland
2 Donnellson Lomax F	reirie City Fairveiri Hanna City Hanna City Hanna City Hanna City	54 Onarga 49 Milford 41 Fowler
Revere Montrose Good Hope	a an and a second secon	Melvin Buckley 1 Wheatfield
Carthage	Bushnell Bardolph Smithfield 136 Lewistown Saybrook Creen	Rankin Hoopeston Otterbein
Warsaw Keokuk Colchester	Bardolph South Pekin Randolph Saybrook C C Randolph Saybrook C C Randolph Saybrook C C C Randolph Saybrook C C C C C C C C C C C C C C C C C C	
Bowen	Vermont Havana San Jose Atlanta Waynesville	idge Rantoul 136 West Thomasboro Denville Lebanon
Canton Loraine Augusta	Rushville Bath Weldon	74 Champaign Fithian Covington
La Grange Clayton	Beardstown Petersburg, I L L I N O I S 125 Virginia Williamsville Waronsburg	Savoy Westville Hillsboro Philo, Homer Georgetown Eugene
6 Quincy Mount	Varietisburg Tallula Sharman	Sidell
		a Grove Ridge Farm
Palmyra • 107	Meredosia 78 Pleasant Leland Springfield 72 Decatur	
Palmyra Payson Pe Hanmbal Baylis G	miereoosia 78 Pleasant Leland Springfield Chapin Juacksonville Grove Rochester Mount Zion Hammond	Newman Chrisman Montezuma z uscola Hume 63 z 36
Palmyra Payson Peulia	riggsville New Berlin View Stonington City Sto	Newman Chrisman Montezuma Sucola Hume 63 4 Arcola Clintor Oakland Paris Clintor
Palmyra Payson Pe Payson Payson Pe Hefnibal Baylis, G Saverton Barry Salt New 79	Winchester 104 Winchester 104 Wonnetter Winchester 104 Wonnetter Winchester 104 1	Newman Chrisman Montezuma Uscola Hume 63 3 Arcola Clinton Oakland Paris Clinton Grandview 16 North Tetre Rest
Palmyra Payson Per Payson Payson Per Baylis, G 24 Saverton Barry 24 Pittsfield 19 London Louisiana	Murrayville Waverly Divernon Kincaid Palmyra, Virden Morsonville 8	Newman Chrisman Montezuma Arcola Cintor, Oakland Paris, October Grandview 10 Haute Z Brazil Charleston West Terre Haute 59
Palmyra Payson Baylis G Heinnbal Baylis G 24 Saverton Barry 19 London 61 Louisiana 61 Clarksville	Winchester Murrayville Winchester Hall Or Greenfield Work Murrayville Winchester Hall Murrayville M	Arcola Chrisman, Montezuma Arcola Clintor Grandview 16 Clintor Grandview 16 Clintor Charleston West Terre Haute 59 Farre Haute 59 Charleston West Terre Haute 59 Charleston West Terre Haute 59 Charleston Parine Clintor 40 Parine
Palmyra Payson Pe Hefninbal Baylis, G 24 Saverton Bary 19 London Pittsfield 54 Bowling Clarksville Farber Eolia	Winchester Wurchester Murrayville Winchester Murrayville Winchester Murrayville Winchester 104 Carrollton 105 Carrollton 105 Carrollton 105 Carrollton 105 Carrollton Ca	Newman Chrisman Montezuma 2 Uscola Hume 5 Arcola Clintor – Clint
Palmyra Payson Pe Hefninbal Baylis, G 24 Saverton Bary 19 London Pittsfield 54 Bowling Clarksville Farber Eolia	Weredosia Tas Pleasant Cland Springfield Mount-Zion Harmmond riggsville New Berlin Grove Rochester Macon Bourbon Bourbon winchester New Berlin View Stonington Daton Berhany winchester 104 Leami Pawnee 29 Taylorville Bethany Winchester 104 Leami Pawnee 29 Taylorville Findlay 32 121 White Roodhuuse Viceron Kincaid Pana Paradise Paradise Findlay 32 121 67 Greenfield Raymond Nokomi Tower Shelbyville Neo 67 Greenfield Witt 51 Herrick Beecher Sigel 101 Litchfield Hillsboro Ramsey City Gilespie	Newman Chrisman Montezuma 2 Uiscola Hume 6 Oakland Paris Clintor Clintor Grandview 16 Matticon Charleston Vest Terre Haute 5 Matticon Charleston Vest Terre Haute 5 Marshall Prairieton 48 Prairieton 48 Prairieton 48 Creek Clay City Greenup Shelburn Montrose Hutsonville 164 Sullivan
Palmyra Payson Polyson Payson Payson Payson Payson Payson Payson Pittsfield Saverton Barry Pitts	Meredosia 7.3 Pleasant Plans Creating Group Soringfield Mount Zion Harimond Winchester New Berlin Storington Bue Mound Macco Bourbon Winchester 104 Loami Pawnee 29 Taylorville Moweau Allivand Murrayville Waverly Divernon Kincaid Taylorville Moweau Allivand Murrayville Viaten Storington Assumption Paradise Findlay 32 121 Murrayville Greenfield Raymond Nokomis Tower, Shelbyville Neo 67 Greenfield Raymond Nokomis Hill Neo Iin Litchfield Hillsboro Ramey Teutoptis Tower, Shelbyville Neo Iin Gillespie Mount Olive Coffeen Stelling Carliver Tower, Shelbyville Neo	Newman Chrisman Montezuma Uscola Hume 63 36 Arcola Clintor, Garbon, Grandview 16 North Terre Haute 2 Brazil, Grandview 16 North Terre Haute 59 Marshall, Prairie Creek Clay City, Greenup Shelburn Montrose Hutsonville 154 Sullivan m
Paimyra Payson Person Paimyra Saverton Barvis, G 24 Saverton Barvis, G 25 Saverton Barvis, G 26 Saverton Barvis, G 26 Saverton Barvis, G 26 Saverton Barvis, G 27 Saverton Barvis, G 28 Saverton Barvis, G 28 Saverton Barvis, G 29 Saverton Barvis, G 20 Saverton Barvi	Weredosia 7.8 Pleasant Plans Crowe Grove Springfield Rochester Mount Zion Harmmond Winchester Jacksonville New Berlin View Stonington Dation Bourbon Winchester To4 Loami Pawnee 29 Taylorville Meweaqua Humbold Murrayville Waverly Divernon Kincaid Taylorville Moweaqua Humbold Winte Roodhpuse Virden Assumption Findlay 32 121 67 Greenfield Raymond Nokomis Hill Neo 67 Greenfield Raymond Nokomis Hill Neo 111 Litchfield Hillsboro Ramsey Teutopiele Sigel 110 Gillespie Mount Olive Coffeen Sigel To 111 Litchfield Soriento 185 Elmo Wratson 111 Litchfield Soriento 185 Elmo To Godfrey Staunton <td>Newman Chrisman Montezuma 2 Uiscola Hume 6 Oakland Paris Clintor Clintor Grandview 16 Haute 2 Brazil Martinsville Clarce Haute 9 Martinsville Prairieton 46 Prairieton 46 Prairieto</td>	Newman Chrisman Montezuma 2 Uiscola Hume 6 Oakland Paris Clintor Clintor Grandview 16 Haute 2 Brazil Martinsville Clarce Haute 9 Martinsville Prairieton 46 Prairieton 46 Prairieto
Palmyra Payson Person Person Payson Person Baylis, G 24 Saveton Barry Pittsfield 19 London Duisiana 61 Louisiana 61 Louisiana 64 Bowling Clarksville Farber Eolia Wellsville Montgomery Citly Hawk Point Troy, Moscow Darville Wright Lake St. Jonesburg City Lake St.	Weredosia 75 Pleasant Clains Grove Rochester Provide New Berlin Grove Rochester Macon Bourbon Winchester New Berlin View Stonington Dation Bethany Winchester Todaksonville New Berlin Stonington Dation Bethany Winchester Todaksonville Waverly Divernon Kincaid Taylorville Moweaqua Humbold Murrayville Waverly Divernon Kincaid Pana Paradise Paradise 67 Greenfield Raymond Nokomis Hill Paradise Tower Shelbyville Paradise 67 Greenfield Witt Fillsboro Ramsey Tower Shelbyville Tower <td>Newman Chrisman Montezuma Uscola Hume 5 3 Arcola Clintor – Carbon Grandview 16 North Terre Grandview 16 North Terre Haute 2 Brazil Martinsville Prairie Greenup Shelburn Martinsville 154 Greenup Shelbur</td>	Newman Chrisman Montezuma Uscola Hume 5 3 Arcola Clintor – Carbon Grandview 16 North Terre Grandview 16 North Terre Haute 2 Brazil Martinsville Prairie Greenup Shelburn Martinsville 154 Greenup Shelbur
Paimyra Payson Payson Paimyra Payson	Meredosia Top Pleasant Plans Creating Springfield Rochester Mount-Zion riggsville New Berlin Grove Rochester Macon Bourbon winchester 104 Leami Stonington Dattor Berhany winchester 104 Leami Pawnee 29 Taylorville Macon Bourbon winchester 104 Leami Pawnee 29 Taylorville Moweaqua Humbold winchester 104 Leami Pawnee 29 Taylorville Woweaqua Humbold winchester 104 Carlinville Assumption Paradise Paradise Paradise 67 Greenfield Raymond Nokomi Tower Shelbyville Neo 67 Greenfield Raymond Nokomi Tower Shelbyville Neo 67 Greenfield Mount Olive Cofferen Steino Teutogale Teutogale 111 Lichfield Fillsboro Ramsey Teutogale Teutogale Teutogale 111 Gillespie Mount Olive Cofferen St. Elmo Watson Teutogale 111 Goffrey Staunton 127 Vandatia	Newman Chrisman Montezuma Uscola Hume 5 Arcola Clintor – Carbon Grandview 18 North Terre Grandview 18 North Terre Haute 2 Brazil Martinsville Creak Clay City Greenup Shelburn Martinsville 154 Sullivan Sterrer haute 5 Martinsville 154 Shelburn Newton Ste Marie Flat Rock Sandborn 130 Palestine Linton Newton Ste Marie Flat Rock Sandborn Busseron Plainville 00 new Plat Rock Sandborn Plainville 00 new Plat Rock Sandborn Plainville 00 new Plat Rock Sandborn Plainville 00 new Plat Rock Sandborn Plainville
Paimyra Payson Person Bavis, G 24 Saverton Barry Pittsfield Salt New 79 19 London 61 Louisiana 61 Louisiana 61 Louisiana 61 Bavis, G 96 Nebd 54 Bowling Clarksville Farber Eolia Hard Wellsville Montgomery City Hawk Point Troy, Moscow Danville Wright Jonesburg Oarrenton Danville Warenton St. Pete 94 Hermann 47 Gasconade	Wirerdosia 7.5 Pleasant Bans Claind Springfield Rochester Mount-Zion Hammond Winchester New Berlin Stouthern Blue Mound Macon Bourbon Winchester New Berlin View Stonington Daitor Berhany Winchester 104 Learni Pawnee 29 Taylorville Waveray Murrayville Waverfy Divernon Kincaid Paylorville Moveaqua Humbold White Rootheuse 104 Carrolton Virden Assumption Paradise 67 Greenfield Raymond Nokonit Tower Shelbyville Neo 67 Greenfield Raymond Nokonit Tower Shelbyville Neo 67 Greenfield Mount Olive Coffeen St. Elmo Watson Tower Shelbyville Neo 67 Goreenfield Mount Olive Coffeen St. Elmo Watson Tower Shelbyville Neo 67 Gordfrey Staunton 120 Greenfield St. Elmo Watson Tower Shelbyville St. Elmo	Newman Chrisman Montezuma Uscola Arcola Grandview 19 Mattinsville Batton Charleston Matrinsville Matrinsvi
Paimyra Payson Person Bavis, G 24 Saverton Barry Pittsfield Salt New 79 19 London 61 Louisiana 61 Louisiana 61 Louisiana 61 Bavis, G 96 Nebd 54 Bowling Clarksville Farber Eolia Hard Wellsville Montgomery City Hawk Point Troy, Moscow Danville Wright Jonesburg Oarrenton Danville Warenton St. Pete 94 Hermann 47 Gasconade	Meredosia 75 Pleasant Plans Ceand Grove Soringfreid Rochester Mount-Zion Mount-Zion Harmmond Winchester New Berlin View Stonington Dation Bourbon Bourbon Winchester 104 Loami Pawnee 29 Taylorville Meweaqua Humbold Murrayville Waverly Divernon Kincaid Taylorville Moweaqua Humbold White Rodnbuse Virden Assumption Findlay 32 121 White Rodnbuse Virden Assumption Tower Shelbyville Neconis 67 Greenfield Ramsey Teutopala Tower Shelbyville Neconis 67 Greenfield Mound Olive Coffeen Fillsboro Ramsey Teutopala To 67 Greenfield Sorinetion 127 Vandala Mason To 111 Lichfield Hillsboro St. Elmo Wason Edgewood St. Peter Edgewood 57 Gradite Staunton 127 Vandala <td>Newman Chrisman Montezuma Uiscola Hume 5 36 Arcola Clintor – Clintor Grandview 16 Nonth Terre Candor Charleston Martinsville Praile ga ledo, 70° Casey Greenup Shelburn Martinsville 154 Sullivan Shelburn Martinsville 154 Sullivan Martinsville 154 Sullivan Martinsville 154 Sullivan Shelburn Martinsville 154 Sullivan Shelburn Sh</td>	Newman Chrisman Montezuma Uiscola Hume 5 36 Arcola Clintor – Clintor Grandview 16 Nonth Terre Candor Charleston Martinsville Praile ga ledo, 70° Casey Greenup Shelburn Martinsville 154 Sullivan Shelburn Martinsville 154 Sullivan Martinsville 154 Sullivan Martinsville 154 Sullivan Shelburn Martinsville 154 Sullivan Shelburn Sh
Paimyra Payson Payson Baylis, G Saverton Barry Salt New 79 19 London 54 Bowling Clarksville Green Eolia Wellsville Wontgomery City Hawk Point Troy Moscow Darville Wight Jonesburg Origination St. Pete Sasconade Charrette Chester New Haven 100 Belas Washington Boles Washington Gray Rosebud 50 Summi	Meredosia Top Pleasant Plans Celand Springfield Rochester Mount-Zion Harmmond ringswile New Berlin Grove Rochester Macon Bourbon wirrayvile New Berlin View Stonington Daton Bethany wirrayvile New Berlin View Stonington Daton Bethany wirrayvile Wavery Diverson Kincald Taylorvile Mereaua Humbold wirrayvile Wavery Diverson Kincald Pana Paradise Paradise wirrayvile Girard Morrisonvile 48 Pana Paradise Paradise wirrayvile Girard Morrisonvile Wit St Finday Stelliville Nekoni dor Greenfield Wit St Herrick Beecher Stelliville Nekoni Tower Shelbyville Nekoni dor Goffey Staunton Greenville Mulberry Grove St. Elmo Watson To dor Brandon Brandon Greenville Mulberry Grove <td>Newman Chrisman Montezuma Uscola Arcola Clintor Clint</td>	Newman Chrisman Montezuma Uscola Arcola Clintor Clint
Paimyra Payson Payson Baylis, G Saverton Barry Salt New 79 19 London 54 Bowling Clarksville Green Eolia Wellsville Wontgomery City Hawk Point Troy Moscow Darville Wight Jonesburg Origination St. Pete Sasconade Charrette Chester New Haven 100 Belas Washington Boles Washington Gray Rosebud 50 Summi	Meredosia 75 Pleasant Dakesorville Celand Springfield Rochester Mount-Zion Harmmond rry Chapin urgesville New Berlin Grove Rochester Macon Bourbon Winchester 104 Loami Pawnee 29 Taylorville Mount-Zion Bourbon Winchester 104 Loami Pawnee 29 Taylorville Moweaua Humbold Winchester 104 Loami Pawnee 29 Taylorville Moweaua Humbold White Roothbuse Virden Assumption Findlay 32 121 Murrayville Waverty Diversonville Raymond Nokonist Tower Shelbyville Ne 0 67 Greenfield Carlinville Raymond Nokonist Tower Shelbyville Ne 1 Litchfield Hillsboro Tas Teutopala Teutopala Teutopala 1 Brighton Benld Mount Olive Coffeen St. Elmo Watson Teutopala 2 Alton Staunton	Newman Chrisman Montezuna Uscola Arcola Arcola Candview 19 Nother Bauton Charleston Martinsville Martinsv
Paimyra Payson Person Bavis, G Saverton Barvis, G Saverton Barvis, G Saverton Barvis, G Saverton Barvis, G Saverton Barvis, G Saverton Barvis, G Pittsfield, Saverton Barvis, G Saverton	Meredosia 75 Pleasant Plans Ceand Group Springfield Rochester Mount Zion Mount Zion Harmmond Winchester New Berlin Okerster Nount Zion Bourbon Dation Bourbon Winchester To4 Loami Pawnee 29 Taylorville Meweaqua Humbold Murrayville Waverly Divernon Kincaid Taylorville Moweaqua Humbold White Rodothpuse Virden Assumption Findlay 32 121 Murrayville Waverly Divernon Kincaid Pana Paradise Paradise 67 Greenfield Raymond Nokomis Hill Neo To 67 Greenfield Raymond Nokomis Herrick Beecher Sigel 110 Litchfield Hillsboro Ramsey Teutong fingle To Godfrey Staunton 127 Vandatia Mason To 9 Gradeta Sorento 185 Edgewood St. Peter Farina Louisv 9 <td>Newman Chrisman Montezuma 36 Arcola Hume 5 36 Arcola Clintor E 36 Arcola Clintor E Clintor E Grandview 16 North Terre Clarbor Carbor Martinsville Paris Narshall Parise E ga Martinsville Prairieton 46 Parise Creek Clay City ga Martinsville Prairieton 46 Shelburn Martinsville Fist ga Terre Haute 54 Sullivan 54 ga To Casey Shelburn Shelburn 54 Martinsville Fist<rock< td=""> Sadborn Fist Newton Ste Marie Flat Rock Sadborn 130 Busseron Plainville 67 Ille Oiney Ste Morioe City 67 Clanoun Francisville Decker West Salem 154 min Petersburg</rock<></td>	Newman Chrisman Montezuma 36 Arcola Hume 5 36 Arcola Clintor E 36 Arcola Clintor E Clintor E Grandview 16 North Terre Clarbor Carbor Martinsville Paris Narshall Parise E ga Martinsville Prairieton 46 Parise Creek Clay City ga Martinsville Prairieton 46 Shelburn Martinsville Fist ga Terre Haute 54 Sullivan 54 ga To Casey Shelburn Shelburn 54 Martinsville Fist <rock< td=""> Sadborn Fist Newton Ste Marie Flat Rock Sadborn 130 Busseron Plainville 67 Ille Oiney Ste Morioe City 67 Clanoun Francisville Decker West Salem 154 min Petersburg</rock<>
Paimyra Payson Pito Paimyra Payson Baylis, G Saverton Barry 19 London Birry 19	Meredosia 75 Pleasant Plans Ceand Grove Soringfreid Rochester Mount Zion Harmmond Winchester Jacksonville Sorington Bue Mound Macon Bourbon Winchester 104 Loami Pawnee 29 Taylonville Meweaqua Humbold Winchester 104 Loami Pawnee 29 Taylonville Moweaqua Humbold Winchester 104 Loami Pawnee 29 Taylonville Moweaqua Humbold White Roothouse Virden Assumption Findlay 32 121 White Roothouse Virden Raymond Nokomis Humbold Tower 67 Greenfield Carrinville Witt Herrick Beecher Sige 67 Greenfield Witt Hillsboro Ramsey Teutopalas To 67 Greenville Mount Olive Coffeen St. Elmo Watson To 68 Staunton 127 Wandala Mason To 7 Spanish L	Newman Chrisman Montezuma Uscola Hume 63 36 Arcola Clintor Oakland Paris Grandview 16 North Terre Jaute 2 Brazil Grandview 16 North Terre Haute 5 Marshall Praine Clarkon Greenup Shelburn Montrose Hutsonville 154 Sulivan Montrose Hutsonville 154 Sulivan Dieterich 33 Robinson Palestine Linton Newton Ste. Marie Grandview Flat Rock Sandborn 130 Busseron Plainville Salen Summer Vincennes Washington Calhoun Francisville Calhoun Francisville Fairfield Albion Mount Princeton City Salen 154 mi Pateka Oakland Fairfield Albion Mount Princeton City Grayville Owensville Fairfield Albion Mount Princeton City Grayville Owensville Fairfield Albion Mount Princeton City Salen 154 mi Pateka Oakland Fairfield Albion Mount Princeton City Grayville Owensville For Branch Lynriville New Ste Paris Biberted Salen 154 mi Pateka Oakland Fairfield Albion Mount Princeton City Grayville Owensville Fairfield Albion Mount Princeton City Grayville Owensville Fairfield Biberted Salen 154 mi Pateka Oakland Fairfield Biberted Fairfield Biberted
Paimyra Payson Pito Payson Baylis, G Salt New 79 19 London Birry 19 London Bir	Moveredosia 75 Pleasant Plans Creating Group Soringfield Rochester Mount-Zion Harmmond Winchester New Berlin Soring Rochester Mount-Zion Bourbon Winchester 104 Loami Pawnee 29 Taylorville Meweaua Humbold Winchester 104 Loami Pawnee 29 Taylorville Meweaua Humbold Write Rodnbuse Virden Barnon Assumption Findlay 32 121 Write Rodnbuse Virden Raymond Nokomis Hill Paradise Paradise Paradise City To	Newman Chrisman Montezuma 36 Arcola Hume 5 36 Arcola Clintor E 36 Classica Paris Clintor E Carbon Grandview 16 North Terre Carbon Carbon Martinsville Praile Classy Praile Classy Greenup Martinsville Praile Classy Greenup Shelburn 54 Sullivan Newton Ste: Marie Flat Rock Sadbon 130 Busseron Plainville 67 Ste: Marie St. Morie Flat Rock Sadbon Noble St. Marie Factor 67 Sterner Vincennes Washington 67 Fardiculu Francisco Factor 67 Charlendale Decker Yeashington 67 Salem 154 mi Petersburg Francisco Francisco Fort Branch Lynnville Francisco Franci
Paimyra Payson Piton Baylis, G Salt New 70 19 London Bary Pittsfield 19 London Bary 19 London Bary 10 London Ba	Meredosia 75 Pleasant Dakesorville Celand Springfreid Rochester Mount-Zion Harmmond ry Chapin Jacksorville Grove Rochester Macon Bourbon wirdeosia New Berlin View Stonington Daton Bethany Winchester Tod Loami Pawnee 29 Taylorville Moweaua Humbold Murrayville Waverly Divernon Kincaid Pana Paradise Paradise 0 67 Greenfield Raymond Nokoni Tower Shelbyville Ne 0 67 Greenfield Raymond Nokoni Tower Shelbyville Ne 10 Jerseyville 11 Litchfield Hillboro Ramsey Teutopala 11 Litchfield Sorento 185 Vandalia Mason Teutopala 10 Gofrey Staunton Sorento 185 Leake Farina Louisv 11 Litchfield Fedwardstille Docanontas St. Peter Farina Louisv	Newman Chrisman, Montezuma 3 Arcola Hume 5 36 Arcola Clintor Octobon Clintor 9 Oakland Paris North Terre Clarbon Clarbon Oakland Paris North Terre Clarbon Clarbon Grandview 16 North Terre Clarbon 6 Martinsville Praine Erer Haute 69 ga Of Casey Creek Clay City 54 Oreenup Shelburn 54 54 Newton Ste: Marie Flat Rock Sadbon Newton Ste: Marie Flat Rock Sandborn 130 Busseron Plainville 67 Newton Salem 154 mi Paroseville 67 Kalenda Abion Mount Prancisco Calhoun Francisco City 57 Albio Mount Prancisco City Gravville Fort Branch Lynnville
Paimyra Payson P	Meredosia Top Pleasant Briggsville Celand Springfreid Rochester Mount Zion Mount Zion Hammond viggsville New Berlin Storington Bue Mount Macon Bourbon Winchester 104 Learni Storington Diaton Berhany Murrayville Waverty Divernon Kincaid Paylorville Macon Bourbon Murrayville Waverty Divernon Kincaid Paylorville Mount Zion Bullivan Murrayville Waverty Divernon Kincaid Assumption Findlay, 32 121 Murrayville Waverty Divernon Kincaid Assumption Findlay, 32 121 Murrayville Greenfield Raymond Nokomi Tower Shelbyville Neo 67 Greenfield Mount Olive Coffeen St. Elmo Teutopals 111 Litchfield Tido St. Elmo Watson Teutopals 60 Godfrey Staunton St. Cose	Newman Chrisman, Montezuma 36 Arcola Hume 5 36 Arcola Clintor - Clintor - Oakland Paris North Terre Clarbon Clarbon Grandview 16 North Terre Clarbon Clarbon Martinsville Praile 2 Brazil ga 00 Casey Creek Clay City Greenup Hutsonville 154 Sullivan Newton Ste. Marie Flat Rock Sadbon 130 Busseron Plainville 67 Bile Oiney Busseron Plainville Salem 154 mi Flat Rock Sadbandon 67 Farifield Albion Montoe City 67 Flim Salem 154 mi Plainville Farceville Noble St. Montoe City 67 Farceville Ooker Praitos 67 Flim Gravville Outroe Farceville Farceville Noble St. Montoe City 67 67
Paimyra Payson Pittsfield Payson Baylis, G Salt New 79 19 London Pittsfield Salt New 79 19 London Clarksville Farber Eolia Wellsville Montgomery City Lake St. Green Eolia Wellsville Worth Muk Point Trov. Moscow Darville Wight Lake St. Gasconade Charrette Chester New Haven 100 Ediance Ba Washington St. Peter Gasconade Charrette Chester New Haven 100 Ediance Ba Washington St. Clair Sullivan Canaan St. Peter St. Pet	Meredosia 75 Pleasant Jacksonville Celand Springfield Rochester Mount Zion Hammond ringswile New Berlin Gree Sotington Macon Bourbon Winchester 104 Loami Pawnee 29 Taylorville Moweaqua Sullivan Murrayvile Wavery Divernon Kincald Paylorville Moweaqua Sullivan Murrayvile Wavery Divernon Kincald Paylorville Moweaqua Sullivan Murrayvile Wavery Divernon Kincald Pana Paradise Paradise 67 Greenfield Raymond Nokomi Tower Shelbyville Neo 67 Greenfield Witt 51 Herrick Beecher Sigel 10 Carlinville Wolt St. Elmo Watson Teutopals 111 Litchfield Hilliboro Ramsey Teutopals Teutopals 111 Litchfield Filliboro Ramsey City St. Elmo Watson 110 Garifore Staunton S	Newman Chrisman Montezuma Uscola Hume 63 36 Arcola Clintor Galdana Paris Clintor Grandview 16 North Terre Haute 2 Brazil Grandview 16 North Terre Haute 2 Brazil Grandview 16 North Terre Haute 2 Brazil Marshall Praine Clay City Greenup Shelburn Montrose Hutsonville 154 Side Summer Vincennes Vestion Kallon Ste. Marie Flat Rock Sandborn 130 Busseron Plainsville Solo Casey Shelburn Newton Ste. Marie Flat Rock Sandborn 130 Busseron Plainsville Calhoun Francisville Salem 154 mi Prioreor City Calhoun Francisville Fairfield Albion Mount Princeton City Salem 154 mi Prioreor City Salem 154 mi Prioreo
Paimyra Payson Pittofield Paimyra Payson Bary Baylis, G 24 Saveton Bary Pittofield Salt New 19 London 54 Bowing Clarksville Green Eolia Farber Eolia Wellsville Wontgomery Clarksville Green Eolia Wellsville Wontgomery Cly Lake St. Darville Wright Jonesburg Uright Jonesburg Charrette Chester New Haven 100 Defiance Ba Washington Boles Rosebud Great 5 St. Clair Sullivan Canaa Gerat 5 St. Clair Sullivan Charrette Chester New Haven 100 Defiance Ba Washington Gray Sullivan Canaa Gerat 5 St. Clair Sullivan Canaa Gerat 5 St. Clair Sullivan Charrette Forest Irondale Short Bend Belgrade Iron Mountain	Alter Pleasant Grow Cland Springfield Rochester Mount Zion Harmond Bourbon Winchester inggsvile New Berlin Winchester New Berlin View Stonington Macon City Bourbon Bourbon Winchester inggsvile New Berlin Wurayvile New Berlin Wavery Divernon Kincald Taylorvile Macon Berhany Bourbon Winchester inggsvile Greenfield Carrollon Virter Assumption Finday Baradise Paradise 67 Greenfield Raymond Nokomi Tower Shelbyvile Assumption 67 Greenfield Raymond Nokomi Tower Shelbyvile Assumption 67 Greenfield Benla Mount Oliv Coffeen St. Elmo Watson To 67 Greenfield Mount Oliv Coffeen St. Elmo Watson To 67 Benla Mount Oliv Coffeen St. Elmo Watson To 68 Graftey Staunton 127 Vandafia Mason Cagewood 7 Banedia Dagedae	Newman Chrisman, Montezuma Arcola Hume 5 36 Arcola Clintor Octobon Clintor - Oakland Paris North Terre Clarbon Clarbon Oakland Paris North Terre Clarbon Clarbon Martinsville Paris North Terre Clarbon Grandview 16 North Terre Clarbon Martinsville Praine Clavon Stellitan galedo Or Casey Creak Clav Clav Stellitan Dieterich 33< Robinson
Paimyra Payson P	Meredosia 75 Pleasant Grow Celand Springfield Rochester Mount Zion Hammond ringswile New Berlin Southern Rochester Macon Bourbon Winchester 104 Laami Pawnee 29 Taylorvile Mount Zion Buluron Murrayvile Waverty Divernon Kincald Paylorvile Moweaque Sullivan Murrayvile Waverty Divernon Kincald Pana Paradise Murrayvile Waverty Divernon Kincald Pana Paradise 67 Greenfield Raymond Nokomi Tower Shelbyville Neo 67 Greenfield Gillespie Witt 51 Herrick Beecher Sigel 10 Carrolton 100 Carlinville Mount Olive Coffeen St. Elmo Watson Tower 111 Litchfield Hillisboro Ramsey Fedgewood St. Elmo Watson Tower 1140 Giflespie Beal Mount Olive Coffeen St. Elmo Watson <td>Newman Chrisman, Montezuma 36 Arcola Hume 53 36 Arcola Clintor Octobon Clintor 9 Oakland Paris North Terre Claroton Carbon Oakland Paris North Terre Claroton 53 Oakland Paris North Terre Carbon Oakland Charleston West Terre Haute 54 Grandview 16 North Terre Clavotity ga Octarieston Paris Clavotity ga Orecnu Stellour Paris Martinsville 154 Sullivan 54 Martinsville 154 Sullivan 54 Nothorse Hutsonville 154 Sullivan Newton Ste Marie Flat Rock Sandborn 57 Allendal Decker Washington 57 Killendal Abloin Mount Princeton City 57 Allendal Gravville Fort Branch Lynville Nobio Gramet FlartRock Soliand<</td>	Newman Chrisman, Montezuma 36 Arcola Hume 53 36 Arcola Clintor Octobon Clintor 9 Oakland Paris North Terre Claroton Carbon Oakland Paris North Terre Claroton 53 Oakland Paris North Terre Carbon Oakland Charleston West Terre Haute 54 Grandview 16 North Terre Clavotity ga Octarieston Paris Clavotity ga Orecnu Stellour Paris Martinsville 154 Sullivan 54 Martinsville 154 Sullivan 54 Nothorse Hutsonville 154 Sullivan Newton Ste Marie Flat Rock Sandborn 57 Allendal Decker Washington 57 Killendal Abloin Mount Princeton City 57 Allendal Gravville Fort Branch Lynville Nobio Gramet FlartRock Soliand<
Paimyra Payson Pitsfield Paimyra Saverton Bary Saverton Bary Saverton Bary Pitsfield Saverton Bary Pitsfield Saverton Bary Pitsfield Saverton Bary Pitsfield Saverton Bary Pitsfield Saverton Bary Saverton	Meredosia 75 Pleasant Jacksonville Celand Springfield Rochester Mount Zion Hammond ringswile New Berlin Southern Blue Mount Macon Bourbon Winchester 104 Loami Pawnee 29 Taylorville Moweaqua Slulivan Murrayvile Wavery Divernon Kincad Paylorville Moweaqua Slulivan Murrayvile Wavery Divernon Kincad Pana Paradise Paradise Murrayvile Girargi Morrsonville 48 Pana Paradise Paradise 67 Greenfield Raymond Nokomi Tower Shelbyville Neo 67 Greenfield Witt 51 Herrick Beecher Sigel 10 Carrolton 109 Carliville Mount Olive Coffeen St. Elmo Watson Teudopale 111 Lichfield Filiboro Ramey Carly Kimundy Carly Kimundy Carly 113 Lichfield Filiboro Garabis Spring Spring<	Newman Chrisman, Montezuma 36 Arcola Hume 53 46 Arcola Paris Clintor Octobon Oakland Paris North Terre Carbon Oakland Paris North Terre 59 Oakland Martinsville Paris Paris Oakland West Terre Haute 59 Martinsville Tarre thaute 59 Martinsville Tarre thaute 59 Greenup Martinsville Tarre thaute Montrose Hutsonville 154 Dieterich 33 Robinson Palestine Notho Ste Marie Flat Rock Sandborn Noble Summer Vincemes Washington Noble Summer Paris Washington Noble Summer Paris Oakland Vincemet Starmet Paris Oakland Cahoun Franciskile Oakland Oakland Gravville
Paimyra Payson Pitsfield Baylis G Saverton Barry Pittsfield Pittsf	Meredosia 75 Pleasant Grove Chand Springfield Rochester Mount Zion Hammond riggsvile New Berlin Southern Blue Mount Macon Bourbon winchester 104 Loami Pawnee 29 Taylorvile Moweaque Stullvan Murrayvile Wavery Divernon Kincaid Paylorvile Moweaque Stullvan Murrayvile Wavery Divernon Kincaid Paylorvile Moweaque Stullvan Murrayvile Wavery Divernon Kincaid Paylorvile Moweaque Stullvan Murrayvile Palmyra Girard Morrsorville Assumption Finday 32 121 Murrayvile 111 Litchfield Hilliboro Ramsey Teutogate Teutogate Teutogate Teutogate Teutogate Brighton Benld Mount Olive Coffeen St. Elmo Watson Teutogate Farian Coarder Staunton St. Fox Carlyle	Newman Chrisman, Montezuma Arcola Hume 5 36 Arcola Clintor Octobon Clintor 9 Oakland Paris North Terre Clarbon Clarbon Oakland Paris North Terre Clarbon 53 Oakland Paris North Terre Clarbon Oakland Charleston West Terre Haute 54 ga Oakland Paris Clarbon Grandview 16 North Terre Clarbon ga Oakland Paris Clarbon ga Contraction Paris Clarbon ga Oakland Paris Paris Paris ga Oakland Paris Paris Paris Paris ga Oakland Hattonville Paris Paris Paris ga Oakland Hutsonville 154 Sullivan 54 Montrose Hutsonville 154 Sullivan 57 Newton Sterneris Sullivan 57 66
Paimyra Payson Pitsfield Baylis G Saverton Barry Pittsfield Pittsf	Meredosia 75 Pleasant Grow Chain Grow Pleasant Rochester Mount Zion Mount Zion Harmond riggsvile New Berlin Southern Blue Mount Macon Bourbon winchester 104 Loami Pawnee 29 aylorvile Moueaqua Humbold Murrayvile Waverty Divernon Kincale Assumption Findlay 32 121 Murrayvile Waverty Divernon Kincale Assumption Findlay 32 121 Murrayvile Graad Morraoville Assumption Tower Shelbyville Nokornit Hill Nokornit Hill Nokornit Hill Nokornit Hill No In 111 Lichfield Fillsboro Ramsey Teutorapic	Newman Chrisman Montezuma Uscola Hume 63 36 Arcola Cintor Oakland Paris Cintor Grandview 16 North Terre Jacail Grandview 16 North Terre Jacail Martinsville 16 North Terre Haute 59 Farme Charleston West Terre Haute 59 Praine Clay City Greenup Shelburn Montrose Hutsonville 164 Sullivan Dieterich 33 Robinson Palestine Linton Newton Ste. Marie Flat Rock Sandborn 130 Busseron Plainville Gravine Ste. Marie Flat Rock Sandborn 130 Busseron Plainville Noble Sumner Vinkennes Urashing Karmel Allendale Decker Vest Salem 154 mi Petersburg Fairfield Albion Mourt Princeton City 57 Allendale Decker West Salem 154 mi Petersburg Fairfield Albion Mourt Princeton City 57 Allendale Decker West Salem 154 mi Petersburg Fairfield Albion Mourt Princeton City 57 Allendale Decker West Salem 154 mi Petersburg Fairfield Albion Mourt Princeton City 57 Allendale Decker West Salem 154 mi Petersburg Fairfield Albion Mourt Princeton City 57 Allendale Decker West Salem 154 mi Petersburg Fairfield Mourt Vernon Grayville Orientsut 66 Darmstadt Elberfeld Boonville 62 Newburgh Mount Vernon Omaha Uniontow reatore City 65 fair and Forest 100 Sturgis Sebree Calhoun Morganfield 61 Rosciare Care-in-Rock Providence flanson Rosciare Care Information 65
Paimyra Payson Pito Payson Bary Baylis, G Salt New 70 19 London Pittsfield 19 London Pittsfield 19 London Pittsfield 19 London Pittsfield 19 London Pittsfield 19 Clarksville Green Eolia Wellsville Wortgomery Clarksville Green Eolia Warrenton St. Pete 94 Hermann 47 Charrette Chester New Haven 100 Defiance Ba Washington Boles Union Gray Rosebud Gerald St. Clair New Haven 100 Defiance Ba Washington Boles Nosebud Gerald St. Clair Sullivan Canaan Forest Irondale Short Bend Back Irontor Salem Mark Twain Cherryville Mark Twain Cherryville National Forest Irondale Short Bend Back Irontor Gladden Lestervill Chervylle Mark Twain Cherryville Mark Twain Cherryville National Forest Irondale Short Bend Back Irontor Gladden Lesterville Articaterville Cherville Articaterville Chervylle National Forest Irondale Short Bend Back Irontor Chervylle National Forest Irondale Short Bend Back Irontor Chervylle National Forest Irondale Short Bend Back Irontor Chervylle Back Irontor	Meredosia 75 Pleasant Grow Claind Rochester Nount Zion Hammond Bourbon ringswile New Berlin Southern Rochester Macon Bourbon wirdrossia New Berlin Suthern Stonington Daton Berhany wirdrossia Taylorvile Wavery Divernon Kincad Paylorvile Moweaque Sullivan wirdrossia Grand Grand Morrsonville Assumption Findlay Sullivan wirdrossia Grand Grand Morrsonville Assumption Findlay Sullivan wirdrossia Taylorvile Morrsonville Raymond Nokomi Tower Shelbyville Neo Garrotton Titl Litchfield Hilliboro Ramsey Teutopala Teutopala Brighton Bend Mount Olive Coffeen St. Elmo Watson Teutopala Godfrey Staunton Strato St. St. Stauno St. Elmo Stauno St. Fore Ferduson Grable <td>Newman Chrisman Montezuma Uscola Hume 63 36 Arcola Cintor Cintor Oakland Paris Cintor Cintor Grandview 15 North Terre Haute Z Brazil Grandview 16 North Terre Haute Z Brazil Martinsvile Praine 39 Martinsvile Praine 39 Creek Clay City Greenup Hutsonvile 154 Sullivan Sterenup Shelburn Newton Ste. Marie Flat Rock Sandborn 130 Busseron Plaestine Linton Newton Ste. Marie Flat Rock Sandborn 130 Busseron Plaestine Linton Noble Summer Virkennes Washington Calnoun Francisville Decker West Salem 154 mi Proceed St. Montoe City 57 Elm West Salem 154 mi Proceson City Grayville Ordensville Francisco Grayville Ordensville Biberfeld New Fort Branch Lynnville 190 Sturgis Sebree Calnoun 190 Sturgis Sebree Stargis Sebree Calnoun 190</td>	Newman Chrisman Montezuma Uscola Hume 63 36 Arcola Cintor Cintor Oakland Paris Cintor Cintor Grandview 15 North Terre Haute Z Brazil Grandview 16 North Terre Haute Z Brazil Martinsvile Praine 39 Martinsvile Praine 39 Creek Clay City Greenup Hutsonvile 154 Sullivan Sterenup Shelburn Newton Ste. Marie Flat Rock Sandborn 130 Busseron Plaestine Linton Newton Ste. Marie Flat Rock Sandborn 130 Busseron Plaestine Linton Noble Summer Virkennes Washington Calnoun Francisville Decker West Salem 154 mi Proceed St. Montoe City 57 Elm West Salem 154 mi Proceson City Grayville Ordensville Francisco Grayville Ordensville Biberfeld New Fort Branch Lynnville 190 Sturgis Sebree Calnoun 190 Sturgis Sebree Stargis Sebree Calnoun 190

Copyright © 1988-2005 Microsoft Corp. and/or its suppliers. All rights reserved. http://www.microsoft.com/streets/ © 2004 NAVTEQ. All rights reserved. This data includes information taken with permission from Canadian authorities © Her Majesty the Queen in Right of Canada. © Copyright 2004 by TeleAtlas North America, Inc. All rights reserved.



Central Region Broadband Action Plan

Goals: To Increase Broadband Access To Increase Useful Adoption

By achieving both Goals, we will stimulate economic development and enhance quality of life within the region.

Objectives –

- 1. Determine DEMAND/NEEDS within each county <u>and use</u> the data to address needs Activities:
- 2. Determine SUPPLY within each county <u>and use</u> the data to address needs Activities:
- 3. Network with collaborate partners with similar objectives Activities:
- 4. Promote and educate on beneficial uses of broadband Activities:
- 5. Review local, state, and federal planning and policies, and act upon when appropriate Activities:
- 6. Develop a Written Broadband Plan showing needs and supply, ways to potentially address the needs, ways to promote adoption, key contacts, and any other critical information needed for successful broadband expansion and adoption.

R = *Research Committee* (Supply/Demand - documenting it and using it to increase broadband access)

CA = *Community Awareness Committee* (Promoting project in order to help gather data, gather best practices, and educate for adoption purposes.)

Environment **Energy** and

 Energy Suppliers Utilities

> Libraries • K-12

Education

• Community Colleges

Workforce Dev. Universities

Performance Government

 Planning Councils Government • Local

The Illinois Broadband

Plan

Health

 ICAHN • IRHN

> U of I Extension Development • DCEO

Chambers of

• Regional/Local Commerce

 Rural Partners Agriculture

Farm Bureau

• Fire

Police

Public Safety

Economic

State Government



How It Works

Governor Pat Quinn is launching a competition that will award up to \$4,000,000 in prize funding to the most promising ultra high-speed broadband deployment projects in Illinois as part of the comprehensive, multi-year *Illinois Jobs Now!* economic development program.

...Illinois is also a land of technology. We're in the process of laying 4,100 miles of new broadband fiber optic cable to light up 5,000 of our schools, libraries, businesses and hospitals with world-class information networks.

...Today, I'm also announcing a \$6 million dollar statewide competition to build ultra-high speed broadband in neighborhoods across Illinois.

Through this challenge, we want our neighborhoods to become Gigabit communities with Internet connections more than 100 times faster than today!

Our goal is to build smart communities that will foster the job engines of the future...

- Governor Quinn's 2012 State of the State Address

Open to any private or public organization, the contest will result in seed funding awards to build or expand world-class broadband networks in Illinois. Each proposal should outline a viable plan to connect at least 1,000 end users to an ultra high-speed broadband network.

The best proposals will outline how completing ultra-high speed network construction by the end of 2013 will, among other objectives:

- Improve employment opportunities;
- Enhance economic development through the development of "smart communities" ;
- Bring Illinois closer to our goal of increasing the proportion of residents with high-quality degrees and credentials to 60 percent by the year 2025;
- · Connect health care professionals with their patients;
- Position Illinois' universities to continue to lead the nation in research, technology and innovation.

This represents another element in Governor Quinn's effort to accelerate innovation and job growth in Illinois. Entrants will be encouraged to develop creative proposals that maximize total project investment and community benefits. Proposals that can serve as proofs-of-concept with a broader impact in Illinois will receive the highest consideration.

Visit <u>www.gigabit.illinois.gov</u> to learn more!



Illinois Department of Commerce & Economic Opportunity



Pat Quinn, Governor Warren Ribley, Director

Information Sessions

These sessions are intended to outline the parameters of the RFA and give prospective applicants an opportunity to ask questions.

Attendance is optional but encouraged.

Chicago Session

Thursday, February 23, 2012

9:00 am—12:00 pm

Michael A. Bilandic Building 160 N. LaSalle Street 5th Floor Auditorium (Room C500) Chicago, IL

The information session is free and open to the public.

Webinar Session

Friday, February 24, 2012

10:30 am-12:00 pm

For more details about how to join the online webinar, visit:

WWW.ILDCEO.NET/ DIGITALDIVIDE

Eliminate the Digital Divide Grant Program

FY 2012 Grant Application Cycle

Background

The Digital Divide Grant Program was established to provide training & access to computers and other technologies to residents in low income communities.

Through this program, the Illinois Department of Commerce & Economic Opportunity awards grants to plan, establish and expand Community Technology Centers (CTCs).

The focus of the program is to support CTCs that provide fundamental technology skills training.

Eligible Applicants

The Department seeks applications from CTCs serving low-income communities. CTCs include:

- Public Hospitals
- Libraries
- Park Districts
 - Educational Institutions
- Non-Profit Organizations

In addition to being an eligible entity the CTC must provide computer access and training to the public for at least twelve hours per week. Full eligibility requirements and a copy of the grant application are available at the web address below.

Eligible Communities

Communities that are eligible include:

- Communities with more than 40% of the students eligible for a free or reduced price lunch under the national school lunch program.
- Communities with more than 30% of the students that are eligible for free lunch under the national school lunch program.

Please see the grant application (available for download at the web address below) for complete eligibility requirements.

TO DOWNLOAD THE GRANT APPLICATION OR FOR MORE DETAILS VISIT

WWW.ILDCEO.NET/DIGITALDIVIDE

Inquiries regarding the Request for Application (RFA) should be directed to Joey Mak via email Joey.Mak@illinois.gov or phone at 312-814-2384.

Submittal

Applications must be submitted to DCEO by close of business on March 16, 2012. Respondents must submit an original and three copies along with an electronic submission of the completed format to

Illinois Department of Commerce and Economic Opportunity Eliminate the Digital Divide Grant Program 100 W. Randolph, Suite 3-400 Chicago, IL 60601 **ceo.DigitalDivide@illinois.gov**

Please note that the conditions for submittal of applications, including the deadline, may not be waived or extended regardless of weather conditions or other circumstances that may delay your proposal. Allow sufficient time for delivery. Any application received after the deadline may be considered for review at the discretion of DCEO. In such cases, DCEO will determine if there are funds available to make additional grant awards.



Connect to Compete

What is Connect to Compete?

Connect to Compete is a national program that brings affordable broadband, computers and digital literacy training to disadvantaged families. The initiative is designed to help residents improve outcomes in education, health, and employment through broadband opportunities and technology solutions. Broadband and home computer access have been linked to increased academic achievement, test scores, and graduation rates.

What does the program offer?

Families can get two years of \$9.95 (plus tax) broadband cable Internet, with a no installation/activation fee option and no modem rental fees (with an option to purchase a \$10 modem). Families can also get a computer with software for \$150. The program will also launch programs for digital training, job skills, and eBooks.

Is my family eligible for discounted Internet and computers?

Eligible families must:

(1) have at least one student enrolled in the Free School Lunch Program;

(2) not be a current subscriber to broadband (or have subscribed in the last 90 days); and(3) not have an overdue bill or unreturned equipment to the participating service provider.

What Internet service providers are participating?

Participating Illinois Internet service providers include: Cablevision, Charter, Comcast (via Internet Essentials program), Mediacom, Suddenlink, and Time Warner Cable. Find providers near you at www.broadbandillinois.org.

How can my family sign up for the program?

Contact the provider in your area. The discounted offers will launch in spring of 2012 and reach all the providers' areas by September 2012.



What kinds of computers are offered? Redemtech, a technology refurbishment company, is offering a refurbished powerful laptop, or desktop with LCD monitor, for \$150 (plus tax). The offer includes free shipping, 90 days phone PC tech support, one year software tech support, and a 90 day extendable warranty. The computer includes Windows 7 Home Premium and MS Office 2007 (a \$250 software value), a DVD player, and a wireless card.

The computer will have preinstalled and activated parental control software, and includes PC based safety tutorials and additional filtering software from iKeepSafe, with preloaded guides for educational, informational and job training.

Starting this year, Microsoft will introduce a series of affordable, high-quality education computers, starting at \$250, that include Windows and Office.

You can learn more about the program and broadband at http://connect2compete.org/

Please contact us if you have questions. Partnership for a Connected Illinois 217-886-4553 eteams@broadbandillinois.org



How Can You Engage the Free Services of Broadband Illinois

Log onto the web site and look around. www.broadbandillinois.org

Post web site in your newsletters and web pages. Tell people that they can go to this site to see potential internet providers, find public internet labs, or to email us about a lack of Internet service availability.

Send us needs within your community so we can log them and try to help find providers. <u>info@broadbandillinois.org</u>

Use our experts, the maps on the web site, and the information about area Internet providers when doing strategic planning or new water lines so you can attempt to get broadband into unserved and underserved areas.

Contact us when you need to get it to an industrial park so that we can see how we can get providers together to help. Consider broadband when grant planning for water lines and sewer.

Let people know that they can have us do presentations on the project and how we can help. This might be to Chambers, School Boards, Rotaries, etc.

Distribute Broadband Illinois web site link to students so that parents learn how to find Internet Access. And, feel free to invite us to help out with information for Open Houses and School Registration.

Send us a success story and picture from your community and we will post on web site

Let us know if there are any broadband advocates in your county that we can help.

Partnership for a Connected Illinois broadbandillino s.org

Broadband Research for the State of Illinois

The Partnership for a Connected Illinois (PCI) is undertaking critical research on behalf of the State of Illinois for the purpose of identifying the current uses of the Internet and the benefits obtained by households, businesses, community institutions, and other organizations across the state. We are collecting information through online surveys that explore what Internet services are being used, how they are used, what motivates uses of the Internet, and barriers to using the Internet. The survey is available at www.broadbandillinois.org.

The results of this research can be made available on request to communities who request it.

Why this is important

Affordable access to broadband services is increasingly essential for participating in the 21st century economy, yet many communities in Illinois continue to be unserved or under-served. A number of initiatives are under way by the State of Illinois to address this shortfall, including the Gigabit Community Challenge and Eliminate the Digital Divide. These programs aim to stimulate and support investments that increase the availability of broadband services to communities and population segments where broadband is lacking.

How you can benefit

- Direct benefit to communities and other organizations that have an interest in expanding the availability of broadband services for their constituents.
- Deeper insights into getting the most benefit of increased adoption & broadband use.
- Help stakeholders that are in the process of applying for the aforementioned grants.
- The interest & demand for broadband can be informed by the level of survey participation by your constituent groups as well

What you can do

Participation is greatly enhanced by local promotion and awareness-raising within your community or constituency. We encourage all who have a stake in improving the availability of affordable broadband services to reach out to their constituents through a combination of:

• Direct outreach to email lists

- Newsletter articles
- Announcements in public meetings
- Public announcement on web sites
- Posters in public Internet locations

PCI will be pleased to provide additional information, outreach assistance, and survey results. For more information please contact Clayton Black at eteams@broadbandillinois.org.

Partnership for a Connected Illinois broadbandillino

USDA Rural Development Grant and Loan Information

Rural Dev – Broadband Relevant Sites

http://www.rurdev.usda.gov/UTP_ContactStaff.html http://www.rurdev.usda.gov/RUSTelecomPrograms.html http://eligibility.sc.egov.usda.gov/eligibility/welcomeAction.do?pageAction=GetSatRules&Nav Key=loan@22 http://www.rurdev.usda.gov/supportdocuments/BBLoanProgramBrochure_8-11.pdf

Community Connect Grant

http://www.rurdev.usda.gov/SupportDocuments/2009faq.pdf 15% match. Community center with broadband access for 2 years. Min 50,000. Max 1.5 million. Very hard to get. Must meet the following requirements:

1. A community recognized in the 2000 U.S. Census or in the 2008 or 2009 edition of Rand McNally's "Commercial Atlas & Marketing Guide"

2. A community in which broadband service is **not** currently available

3. A community with population not exceeding 20,000

http://www.rurdev.usda.gov/supportdocuments/CC2011RegAndNOSA.pdf

Loans

If there is any current broadband in your community, there are options for loans http://www.rurdev.usda.gov/utp_infrastructure.html

Distance Learning Grant http://www.rurdev.usda.gov/UTP DLT.html

Telecommunications Infrastructure Loan Program

http://www.rurdev.usda.gov/utp infrastructure.html

Farm Bill Broadband Program

http://www.rurdev.usda.gov/utp_farmbill.html

Partnership for a Connected Illinois broadbandillino s.org

Using the Internet To Market Your Ag Business

This link has an article full of info on using social networks to open communication between customers, potential customers, and your business. It also has links to lots of other items! <u>http://www.allthingscrm.com/social-networking-for-business/social-networksconnect-you-to-your-customers.html</u>

Here's a link on "HOW TO: Market Your Small Business With No Budget" http://mashable.com/2010/05/19/market-business-no-budget/

34 Ways to Use YouTube for Business http://gigaom.com/collaboration/34-ways-to-use-youtube-for-business/

Illinois Farm Beginnings is a great way to jump-start your entrepreneurial farm business. It is a year-long training and support program. http://www.illinoisfarmbeginnings.org/

These are websites where you can list your business with no cost to you. http://www.agr.state.il.us/markets/farmers/

http://www.farmerdirect2you.com/farms-illinois.aspx

http://www.localfarmproducts.org/farmstands.html

http://www.illinoiswherefreshis.com/

http://www.pickyourown.org/IL.htm

http://www.illinoisfarmdirect.org/findmarkets.cfm

Connecting With Customers

Using the Internet



The Internet can open the door to new customers. There are many free sites that you can use to help market your business; and you can create a site of your own.

Facebook is a wonderful free marketing tool. Post recipes, events, or reminders that your produce is in season. You can also post videos and pictures. www.facebook.com

<u>To:</u>	Barb	LovesF	Peache	s@ya	ahoo.co	om									
	Add C	Cc I Ad	d Bcc												
Subject:	Pead	ch Fest	tival!												
	At At	tach a	file In	sert:	Invitatio	on									
в z	u	J- 7	г. т.	P	1	≥ 1≡	:≡	•=	E	"	=	≡	=	.	<u>« P</u>
Dear F	riend,	2													
Our pe Our ad															

We will have our annual Peach Festival on Saturday, July 13, 2012 from 1pm to 4pm. Peach cobbler with home made ice cream will be among the many choices for desert. For more information and recipes, see our web site at <u>www.kennedypeaches.com</u> I have attached a free peach recipe for you. Enjoy! Sincerely,

Sincerely, Mrs. Dorothy "Peach" Kennedy

> Email newsletters or a note when you have an upcoming event, when you have a special, or when the produce is ready. Include your web address so customers can get more info. Set up free email at www.yahoo.com or www.gmail.com



YouTube Videos can be used for product demonstrations, sharing recipes, testimonials ... your imagination is the limit.

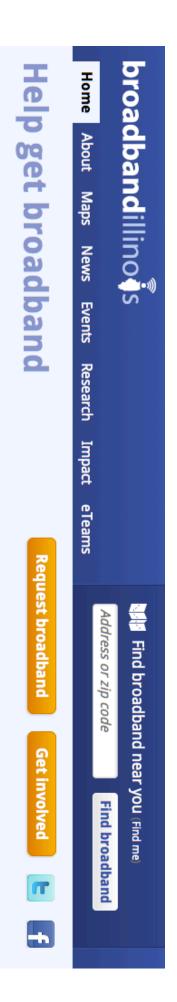


What's Your Web Address?

Websites require a small fee to register your web site name and usually have a monthly fee. Free tools are available for do-it-yourselfers to create the site, or you can pay someone. Wix.com, webs.com, weebly.com, and intuit.com all offer free and easy web design tools, and some even offer free hosting. Ask your fellow growers what they use.



97% of customers search for businesses online. Google Places is a free platform that will help ensure they find **your** business web site. List your business in search results, set your service area on Google Maps, post pictures and videos, and more. To get started listing your business, visit http://www.google.com/places/



Overview

Request Broadband Service



Request Broadband Service

get connected. Just follow the steps below to get started. What can you do if you don't have broadband in your area? Broadbandilinois.org will help make it easier for you to

- 1. Check for carriers in your area by using the widget on our website found here. If there are carriers listed, you can contact them to get connected.
- 2 If the carrier lets you know service isn't available, you can fill out the form below and we'll see to it that carriers in your area know you're ready to have high speed internet at your home or business.

		Mailing address	Business	Name
City	Apartment, suite, etc.	Street address		First name
ST ZIP	e, etc.			Last name
			(if applicable)	

Finding Internet Service



Dear Parents and Community Members,

Broadband Illinois, also known as Partnership for a Connected Illinois, is a grant funded non-profit organization working to help people and businesses find good access to the Internet in Illinois. We do not charge for services.

If you need access, you can go to a friend's house or the library and type in www.broadbandillinois.org. Then type your address in the white box. It should pull up possible Internet Providers in your area. Use your yellow pages or search the Internet to find a phone number for the provider to confirm if there is service for your home. If you have problems or can't find service, feel free to call **217-886-4553** or email us at **eteams@broadbandillinois.org**

You will need to look at several things when considering Internet service:

		What	works	for	your	neighbor	s
--	--	------	-------	-----	------	----------	---

Availability

Cost

Speed (Too slow can cause problems with movies, gaming, pulling up pages quickly, etc. But, at some speed, you do not need more speed because increasing it will not make it appear any faster - instant is instant. Try online videos and gaming to check speed; and get two users on at once if possible.)

Download limits (Can be very restrictive if you want to watch movies or download large files)

Reliability

If you wish to volunteer to help us get the word out or find problem areas, feel free to contact us.

Finding Internet Service

Dear Parents and Community Members,

Broadband Illinois, also known as Partnership for a Connected Illinois, is a grant funded non-profit organization working to help people and businesses find good access to the Internet in Illinois. We do not charge for services.

If you need access, you can go to a friend's house or the library and type in www.broadbandillinois.org. Then type your address in the white box. It should pull up possible Internet Providers in your area. Use your yellow pages or search the Internet to find a phone number for the provider to confirm if there is service for your home. If you have problems or can't find service, feel free to call **217-886-4553** or email us at **eteams@broadbandillinois.org**

You will need to look at several things when considering Internet service:

What works for your neighbors
Availability
Cost
Speed (Too slow can cause problems with movies, gaming, pulling up pages quickly, etc. But, at some
speed, you do not need more speed because increasing it will not make it appear any faster - instant
is instant. Try online videos and gaming to check speed; and get two users on at once if possible.)
Download limits (Can be very restrictive if you want to watch movies or download large files)

Service

] Reliability

If you wish to volunteer to help us get the word out or find problem areas, feel free to contact us.